
CAMP-CALIFORNIA THE CAMPER'S GUIDE TO CALIFORNIA





(877) 947-6526 · RVon

Ask how you can camp all year with our Thousand Trails Pass!

Our Thousand Trails pass is offered by MHC Thousand Trails Limited Partnership, Two North Riverside Plaza, Suite 800, Chicago, IL 606 with the Department of Licensing, State of Washington as required by Washington Law. Value, quality, or conditions stated and performance the merits or qualifications of any registration, advertising, or any gift or item of value as part of any promotional plan.









theGo.com/California

06. This advertising is being used for the purpose of soliciting sales of resort campground memberships. This document has been filed ances on promises are the responsibility of the operator, not the Department. The filing does not mean the Department has approved

Unforgettable Adventures.



Feel-Good Savings.

Heed the call of adventure with great insurance coverage. 15 minutes could save you 15% or more on RV insurance.



geico.com | 1-877-434-2678 | Local Office

THE CAMPER'S GUIDE TO CALIFORNIA 2020



Camp-California - The Camper's **Guide to California**

A reach of over 300,000 distributed through:

- California Welcome Centers
- California Visitor Centers
- Chambers of Commerce and Convention & Visitor Bureaus
- CampCalNOW Member Parks
- RV Shows
- RV Dealerships & Service Shops
- RV Rental Agencies
- Camping World Stores & Bass Pro Shops
- Camp-California.com

Publisher

Camp-California Marketing subsidiary of CampCalNOW

Creative

Becker 505, LLC Creative Director - Chad Becker

Contact

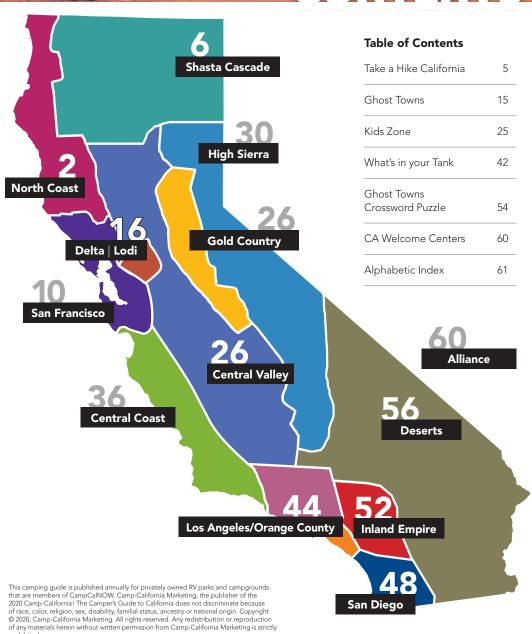
PO Box 5648 Auburn, CA 95604 info@camp-california.com

www.camp-california.com www.facebook.com/CampCalifornia

All information has been compiled carefully to insure accuracy at time of publication. However, it is subject to change, and Camp-California Marketing cannot guarantee accuracy of all information furnished and is not responsible for errors or omissions. The parks with full listings herein are included because of dues paid to CampCalNOW. The parks have supplied information and purchased advertising. Therefore, the parks themselves are solely responsible for the accuracy of the information.

Additional Copies: Single copy postage fee \$5 (US), \$10 (all other countries). Mail to Camp-California Marketing, PO Box 5648, Auburn, CA 95604.





Photos compliments of Visit California, KOA, California State Parks and various visitor

bureaus and businesses from around the state





From the Oregon border to San Francisco, the North Coast is best known for its gentle giants, historical lighthouses, quiet forests blanketed with fog, and abundant, lush vineyards.

Red BI With Coastal Redwood trees more than 300 feet high and 1,000 years old, the forests of the North Coast hold a distinct magic to the visitor while the Pacific Coast is a bustling commute for the roughly 15,000 gray whales migrating through its waters.

See the majestic beauty of the Avenue of Giants or create your own adventure hiking, fishing and surrounding yourself with the local wildlife while you experience new generations of farmers and winemakers focus on preserving the land as well as producing amazing food and wine.

	etalu an R
THAT'S A VERY BIG PAGE THIS VAY TO MARE BIG TREES	

	PARK NAME	<i>13</i> 37	140 W	T. T.	PULL CRSW	Knyy 07	AFS JOHN G	100 TAN		25	BIG ALON	S W	8	P (00)	, 8t	to de	PLAY WEND	045 4
1	Xaa-wan'-k'wvt Village & Resort		50	•	•	•	•	•		•	•	•	•		•	•		•
2	Ramblin' Redwoods		50	•	•	•	•	•	•	•	•	•	•			•	•	•
3	Village Camper Inn	135	50	•	•	•	•	•			•	•	•			•		•
4	Mystic Forest RV Park	30	30	•	•	•	•	•	•	•	•	•	•			•	•	•
5	Kamp Klamath RV Park & CG	33	50	•	•		•	•	•			•	•			•	•	•
6	Sounds of the Sea	53	50		•	•	•	•	•			•	•		•	•		
7	Mad River Rapids RV Park	92	50		•	•	•	•	•	•		•	•	•	•	•	•	•
8	Johnny's Marina & RV Park	45						•								•		•
9	Riverwalk RV Park & CG	89	50	•	•	•	•	•	•	•		•	•	•	•	•	•	•
10	River's Edge RV Park	49	30	•			•	•			•		•			•		•
11	Redcrest Resort	12	30	•	•	•	•					•			•	•	•	•
12	Dean Creek Resort	19	30	•	•	•	•	•	•			•	•	•	•	•	•	•
13	Benbow KOA & Golf	112	50	•	•	•	•	•	•	•		•	•	•	•	•	•	•
14	Redwoods River Resort CG	50	50	•	•	•	•	•	•	•	•	•		•		•	•	•
15	Sportsman's Park LLC	12	50				•					•				•		•
16	Pomo RV Park & Campground	83	50	•	•		•	•	•	•		•	•			•		•
17	Sleepy Hollow RV Park	12	30	•	•		•			•		•				•		•
18	Albion River Campground	18	30	•	•		•	•	•			•	•			•		
19	Gualala River Redwood Park	3	30	•			•	•	•							•	•	
20	Aurora RV Park & Marina	54	50	•	•		•	•		•	•	•	•			•	•	•
21	Northport MH & RV Park	20	30				•	•				•				•		•
22	Clear Lake Campground	23	30	•	•	•	•	•	•							•	•	•



SMITH RIVER



Xaa-wan'-k'wvt Village & Resort

12420 Hwy 101 North | Smith River, CA 95567 (707) 487-3141 | xvresort.com

Located on the pristine Smith River. 143 sites, accommodates 40ft RVs, comfort station, showers, riverfront sites, 20/30/50 amp service, full & partial hookups, pull thrus, sewer, water, tent sites, WiFi, Cable TV, boating & launch, fishing & more

CRESCENT CITY



Ramblin' Redwoods Campground & RV Park

6701 Highway 101 N | Crescent City, CA 95531 (707) 487-7404 | ramblinredwoodsrv.com | info@ramblinredwoodsrv.com Centrally located. Near Redwoods Nat'l Forest, Trees of Mystery. Camp under the Redwoods. Full hookups, cabins, tent sites. Clubs/Groups/ Pets welcome. Free Wi-Fi. Open year round. Fully furnished cabins!



Village Camper Inn

1543 Parkway Dr | Crescent City, CA 95531 (707) 464-3544 | VillageCamperInn.com | info@villagecamperinn.com From N: Washington Blvd Exit, L on Washington, L on Parkway. From S: Parkway Dr Exit, 1/4 mi on R. Centrally located between the Pacific Ocean & Redwood National Park. We offer a naturalized setting among Redwoods & other native trees. It's simply a great place to stay.

KLAMATH





Mystic Forest RV Park

15875 US Hwv 101 | Klamath, CA 95548

(707) 482-4901 | mysticforestrv.com | carolyn@mysticforestrv.com 4 mi N of Klamath, 15 mi S of Crescent City, 65 mi N of Eureka, 1 mi S of Trees of Mystery. Family park in a forest setting. Redwood gift shop. Game room, horseshoes, playground. 18 hole mini-golf. Free WiFi. Near ocean/coastal hiking trails. RV storage. Mo/wk rates. Tourist info available. Open all year.



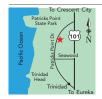


Kamp Klamath RV Park & Campground

1661 W Klamath Beach Rd | Klamath, CA 95548

(707) 482-0227 | kampklamath.com | kampklamath@msn.com Exit Hwy 101 at Klamath Bch Rd Exit 768, L at stop, 2 mi to 2nd park on R. 33 acres. bordering Redwood Nat'l Park on Klamath River. Pullthrus, tent sites. Tables, fire rings, firewood. Phone, internet, groceries, tackle.Free Direct TV at each site. Salmon & steelhead fishing. Hike, swim, shuffleboard, volleyball.

TRINIDAD



Sounds of the Sea

3443 Patricks Point Dr | Trinidad, CA 95570 (707) 677-3271 | soundsofthesea.us

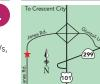
reservations@soundsofthesea.us

From Jct Hwy 299/Hwy101, go 17¾ mi N on Hwy 101, then 1¼ mi S on Patricks Point Dr. Enter on L. Full hookup sites, some with ocean views. Cable, phone, Wi-Fi at coach, laundry, groceries. Walk to ocean. Open Feb 1 - Nov 1



California is home to 9 of the 59 National Parks in the US.

ARCATA



Mad River Rapids RV Park

3501 Janes Rd | Arcata, CA 95521

(707) 822-7275 | madriverrv.com | stay@madriverrv.com Take Giuntoli Rd off Hwy 299. Take Janes Rd exit off Hwy 101. Restaurant on premises. One of the finest facilities in Northern CA. In Redwood Country, near coast. Grassy sites, paved roads, sparkling showers. Rec room. Playground, basketball, picnic, BBQ. Video rentals. Open year round.

EUREKA



Johnny's Marina & RV Park

1821 Buhne Drive | Eureka, CA 95503

(707) 442-2284

King Salmon Avenue exit, 4 miles South of Eureka. Big Rig Access, full hookup, 30&50amp. Beach combing. Laundry facility. Pet friendly.

FORTUNA

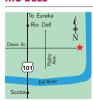


Riverwalk RV Park & Campground

2189 Riverwalk Dr | Fortuna, CA 95540

(707) 725-3359 | riverwalkrvpark.com | riverwalkrv@gmail.com Hwy 101, Riverwalk/Kenmar, Exit 687. Avenue of the Giants, beaches, mtn rivers, ocean, Victorian Ferndale nearby. Mini-mart, gifts, collectibles. Free Wi-Fi, computer hookups at site. Lrg rec room, kitchen. Cabins. Wk/Mo/Grp rates. AAA/Good Sam/KOA discount.

RIO DELL



River's Edge RV Park

620 Davis St | Rio Dell, CA 95562

(707) 764-5420 | riversedgepark.com | riversedgerv@gmail.com From 101 N: take Exit 680, Davis St & head L. From South: take Davis St, turn R. Quiet setting along Eel River Bluffs. Easy access to Avenue of the Giants, ocean beaches, Victorian Ferndale. Acres of riverfront to walk your pet or stretch your legs. Day/Wk/Mo rates. Open year round.

REDCREST



Redcrest Resort

26459 Avenue of the Giants | Redcrest, CA 95569

(707) 722-4208 | redcrestresort.com

Hwy 101 35 mi S of Eureka, Exit 667. On Avenue of the Giants winding through Humboldt Redwoods State Park. Family owned & operated. Housekeeping cabins with kitchens. Playground, picnic area. Gift shop featuring unique redwood souvenirs. Salmon & steelhead fishing. Ocean fishing nearby. Pets ok.

REDWAY



Dean Creek Resort

4112 Redwood Dr | Redway, CA 95560

(877) 923-2555 | stayhereandplay.com | deancrk@humboldt.net Off US 101: 2 mi N of Garberville Exit 642 or 60 mi S of Eureka (Redway exit). Easy frwy access. Quiet park on Eel River. Explore Ave of the Giants, catch salmon, steelhead in winter, explore "Lost Coast." Level, shady sites, picnic tables, BBQs. Motel accommmodations (6 cabins). Groups Welcome. Visa/MC.

GARBERVILLE



Benbow KOA & Golf

7000 Benbow Dr | Garberville, CA 95542

(707) 923-2777 | koa.com/campgrounds/benbow

info@benbowrv.com

2 mi S of Garberville on Hwy 101, Redwood Country, take Exit 636. Country club setting, 9 hole golf course by the Eel River. Full hookup paved sites, patios, picnic tables, lawns. Cable TV, free WiFi. Pool, hot tub, splash park, sport court, playground. Cottages available. Dining room, cocktail lounge at our Historic Benbow Inn.

LEGGETT



Redwoods River Resort & Campground

75000 Highway 101 N | Leggett, CA 95585

(707) 925-6249 redwoodriverresort.com

redwoodsriverresort@gmail.com Rvr access, rec-room w/free sports amenities. Centrally located to Ave of the Giants, Ft. Bragg. Perfect for reunions/weddings. Cozy new bar (beer, wine, espresso, hot food). Fmly park, motel rms, cabins w/ kitchenettes, patio, bocce ball.

10

11

NORTH COAST

FORT BRAGG



Sportsman's Park LLC

32094 N Harbor Dr | Fort Bragg, CA 95437

(707) 357-2208 | sportsmansrvpark.com | sportsmanspark@mcn.org Hwy. 101 to Willits. W on Hwy 20, N on Hwy 1. Past bridge, R on N. Harbor Dr into harbor. Along river. Newly reactivated & updated park. Handicap restroom w/hot shower. 17 sites w/pier access on the Noyo River. Walk to jetty, off leash dog beach, excellent dining & views. Wifi





Pomo RV Park & Campground

17999 Tregoning Lane | Fort Bragg, CA 95437

(707) 964-3373 | pomorv.com | happycampin2u@yahoo.com 1 mi S of Hwy 20 on Hwy 1, E side of Hwy. Wooded, 17 acres, secluded large individual sites. Quiet. Clean restrooms, laundry, group & tent area, meeting room. Cable TV, WiFi. Fire rings & picnic tables. Fishing, diving, Skunk Train, Botanical Gardens nearby. Nicest park in the area. Good Sam Park.


WILLITIS



Sleepy Hollow RV Park

30661 N Hwy 101 | Willits, CA 95490 (707) 459-0613 | sleepy_hollow@hughes.net

Hwy 101 & Junction of Shimmins Ridge Rd. 8½ mi N of Willits. Small park with long pull thrus, 30 amp max. Tenters & Pets welcome. Beautiful area, pond & small rec room. Limited WIFI access. Nice book exchange. Lots to do within an hour's drive. No credit cards or online reservations accepted.



ALBION



Albion River Campground

34500 Hwy 1 | Albion, CA 95410

(707) 937-0606 | AlbionRiverCampground.com

contact@albionrivercampground.com

Canoe/kayak Albion River, sportfishing; salmon, rockfish, crab, abalone dive, spear fishing. Launch ramps, rental dock space (boats up to 24'), 3 rental trailers, group camping, cafe-breakfast/lunch. Bathroom &

GUALALA



Gualala River Redwood Park

46001 Gualala Rd | Gualala, CA 95445

(707) 884-3533 | gualalapark.com | grrp@mcn.org From S: 40 mi N of Jenner, turn E after crossing Gualala River on Old State Hwy. From N: turn E between town & river on Old State Hwy. Go ½ mi, R on Gualala Rd, ½ mi to park. CAMP IN REDWOODS ON THE RIVER, BY THE SEA. Open Mid-May thru Mid-September.

NICE

16



Aurora RV Park & Marina

2985 Lakeshore Blvd | Nice, CA 95485

(707) 274-5531 | EnjoyOurPark.com | info@EnjoyOurPark.com Just off Hwy 20, take Collier S to Lakeshore, L ½ mile. Lakefront sites! Fishing right from the park, free canoe & kayaks. Bird species galore. Pets, kids, clubs and reunions are welcome. Let us make your stay as phenomenal as our awesome lakeside vistas!

LAKEPORT



Northport MH & RV Park

5020 Lakeshore Blvd | Lakeport, CA 95453

(707) 263-6311 | northportpark.com

Right on Clear Lake, enjoy majestic lake views, direct access to the lake for boating. 5 miles north of Lakeport restaurants, shops, and park. Clear Lake is also rated as one of the top Bass fishing lakes in the

CLEARLAKE



Clear Lake Campground

7805 Cache Creek Way | Clearlake, CA 95422 (707) 994-2236 | campclearlake.com

hello@campclearlake.com

From Hwy 53 turn W on Old Hwy 53. Immediate L onto Cache Creek Way. Park is at the end of the road. Clear Lake Campground is the Vintage American Vacation. Clean restrooms & showers. Pets & groups welcome. We love vintage trailers & host several rallies each year. Fishing, kayaking, birding. Close to dining, wineries, casinos. Open year round.

LONG TERM STAY



Manor Oaks Overniter

700 East Gobbi | Ukiah, CA 95482 | (707 462-0529





Take a Hike (alifornia

With nearly 5,000 moderate trails ranging from ½ mile to 349 miles it is no wonder California is rated in the top 10 of best states to hike. From the lowest point of 246 below sea level to the highest hike at 14,505 above and everything in between California's trails never disappoint. With names like Bumpass Hell and Devils Punchbowl and labeled as "out and back" "lollipop" or "loop" there is a trail for everyone in California. If you are looking for a great trail in your region check out some of the staff favorites.

North (oast

James Irvine Trail

Difficultly: Easy

Distance: 9 miles round trip

Gain: 450 feet

A great all around trail in the Redwoods

for nature trips and birding.

Shasta Trinity Bumpass Hell Trail

Difficulty: Easy

Distance: 3 miles round trip

Gain: 300 feet

Although the name may indicate otherwise this easy hike includes well-marked trails and a boardwalk so visitors

can view the boiling springs.

San Francisco

Rodeo Beach Coastal Trail

Difficulty: Moderate Distance: 4.8 Mile loop

Gain: 954 feet

Enjoy beautiful views of the rolling Bay Area hills and Pacific Ocean throughout this entire hike.

Delta Lodi

Cosumnes River Walk

Difficulty: Easy / ADA Accessible

Distance: 3.1-mile loop

Gain: 16 feet

This is a great hike for nature lovers with a variety of habitats from native grasslands, willow forests, marshland and more.



(entral Valley Pena Adobe Hills

Difficulty: Moderate

Distance: 3.2 miles out and back

Gain: 721 feet

With over 470 acres of hiking and biking trails this is a great stop off I-80 to stretch your legs. See if you can find the tree swings for a photo opportunity.

CONTINUED ON PAGE 43

YOUR REDWOODS CAMPING DESTINATION

KAMP KLAMATH

RV PARK | CAMPGROUND | CAFE





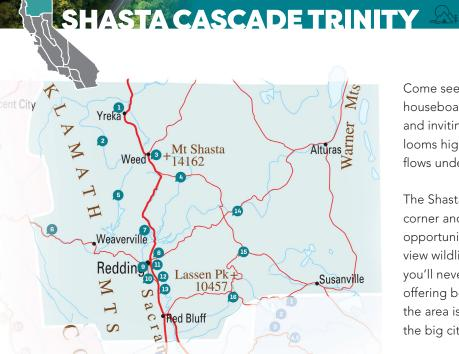


Redwood National and State Parks | Trees of Mystery | Klamath Jet Boat Tour
Ocean World | Yurok Tribal Grounds | Wild Rivers Coast | Open All Year

WWW.KAMPKLAMATH.COM |

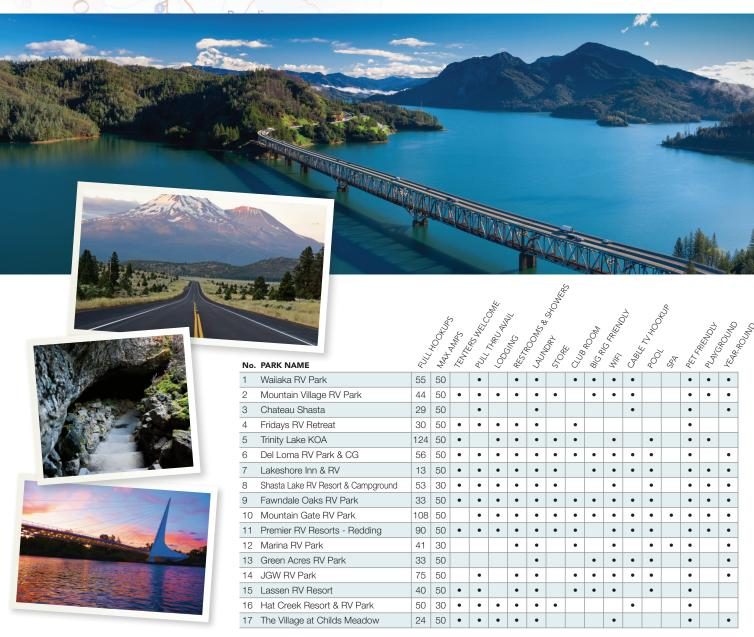
KAMPKLAMATH@MSN.COM

707.482.0227



Come see Upstate CA! This is the place for blue-ribbon fishing, houseboats anchored in cool lakes, countless campgrounds, and inviting trails for hiking and mountain biking. Mt. Shasta looms high above with snowcapped volcanoes, while lava still flows under Lassen Volcanic National Park.

The Shasta Cascade Trinity region is California's northeast corner and outdoor-lover's paradise! With numerous opportunities to hike along trails, go boating, see waterfalls, view wildlife, picnic by lakes and streams, fish, hunt and more, you'll never run out of things to explore. There are small towns offering boutiques to shop in and cafes to dine or sip coffee at, the area is an ultimate escape from all the hustle and bustle of the big cities.





YREKA



Waiiaka RV Park

1

240 Sharps Rd | Yreka, CA 96097



REDDING

Fawndale Oaks RV Park

(530) 842-4500 | waiiakarvpark.com | waiiakarvpark@gmail.com I-5 Exit 773. Nbnd: Exit R off frwy. L on Fairlane, R on Sharps Rd. Sbnd: Exit L off frwy. L on Fairlane, R on Sharps Rd. Easy on/off frwy. Shaded sites. Very clean. Security cameras. Coded entry restooms. Propane. Rain Rock Casino right next door! Excellent Good Sam ratings.



ETNA



Mountain Village RV Park

30 Commercial St | Etna, CA 96027 (530) 467-5678 | etnarvp.com | etnarvp@sisqtel.net I-5: Exit 773 in Yreka, W to light, L on Ft Jones Hwy (Hwy 3). 261/2 mi W of I-5. At Etna, turn L at Dotty's Cafe, about 1/4 mi. Great for outdoor enthusiasts. Relax & enjoy mountain views. Nearby: fishing, hunting, casino. Clean showers. Free Wi-Fi. Park model rental. Open all year.



MT. SHASTA





14161 Holiday Rd | Redding, CA 96003

(530) 926-3279 I-5 Central Mt. Shasta Exit 738, turn West on Lake St, ¼ mile to Old Stage Road, turn left. Large shady trees in park-like setting. Snowcapped Mt. Shasta and surrounding mountains can be seen through the trees. OPEN ALL YEAR.

(530) 275-4600 | mt-gatervpark.com | info@mt-gatervpark.com I-5 Exit 687/Mountain Gate. Turn R onto Holiday Rd. Go ½ mi. Lrg. shaded sites, lawns, clean & neat. Pull-thrus. Pool, new spa. Wi-Fi. Gateway to Shasta area. Great for outdoor enthusiast, fishermen. Children, pets welcome. Open all year. Named a "Top 100 Parks in Nation" by Trailer Life.

McCLOUD



Premier RV Resorts - Redding



280 N Boulder Dr | Redding, CA 96003 (530) 246-0101 | PremierRVResorts.com

redding@premierrvresorts.com

Quiet shady oasis in north Redding close to city amenities. Good Sam "Best of the Best" RV park in CA. Relax, enjoy the sounds of birds, our own waterfall, meet friendly staff. Beautiful 16-acres, roomy paved sites, seasonal pool, exceptional restrooms, & concierge service.

Fridays RV Retreat South Squaw Valley Rd | McCloud, CA 96057



(530) 964-2878 | fridaysrvretreat.com | fridaysrv@frontiernet.net Go 6 miles on Squaw Valley Road from Chevron Station on Highway 89. We have 5 miles of walking trails, fly fishing ponds, 3 miles to lake, 5 miles to golf course, 400 acres, streams, meadows, shade and no road noise. New RC Airport. Open May 1 - Sept 30.



Marina RV Park



2615 Park Marina Dr | Redding, CA 96001

(530) 241-4396 | marinarvpark.com | marinarvpark@outlook.com On the beautiful Sacramento River, no freeway noise. Hot showers. Shopping, aqua golf, movie theater, restaurants, Turtle Bay & Sundial Bridge within walking distance. 15 minute drive to Shasta & Whiskeytown Lakes. Open all year.

TRINITY CENTER



Trinity Lake KOA



60260 Hwy 3 | Trinity Center, CA 96091 (800) 562-7706 | trinitylakekoa.com | trinitylake@koa.net I-5 N: Hwy 299W, 40 mi to Weaverville. Hwy 3 N 30 mi to Trinity Center. I-5 S: Take Hwy 3 exit in Yreka, 70 mi to Trinity Center. Big rigs use I-5 N directions. 90 acres at N end of Trinity Lake. Easy access to water or Trinity Alps. Modern conveniences, activities & amenities.



Green Acres RV Park



4812 Westside Rd (SR273) | Redding, CA 96001 (800) 891-6777 | greenacresrvpark.com | greenacresrvp@gmail.com

I-5 Exit 675, W to SR 273. N 1 mi to Kenyon Dr. Go ¼ blk N on Westside Rd (frontage rd). South Redding. A guiet park with large sites, concrete pads, free Wi-Fi, and pool. No on-site restrooms. Near Redding RV Center, the Sac River public boat ramp, and the Win-River casino.

BIG BAR



Del Loma RV Park & Campground

6

(530) 623-2834 | dellomarv.com | delloma@snowcrest.net On Hwy 299, 70 mi W of Redding on I-5 or 64 mi E of Arcata on Hwy 101. Relax in the shade & enjoy the soothing beauty of the Trinity River. 20 ac, 1/8 mi of river frontage. Excellent steelhead & salmon fishing. Gold panning, rafting, 18 hole mini golf, pool, laser tag, hiking. Rec room, video games, pool table. Level sites.



JGW RV Park

6612 Riverland Dr | Redding, CA 96002 (530) 365-7965 | jgwrvpark.com | jgwrvpark@charter.net I-5 Knighton Rd Exit #673. Super fishing on Sacramento River. Plush green landscaping, pool, and large concrete Pull-thrus. Premium spaces on river, WiFi. TV, Family owned and operated. Open year

LAKEHEAD



Lakeshore Inn & RV

& trailer rentals. Open year round.

21720 State Hwy 299 | Big Bar, CA 96010



20483 Lakeshore Dr | Lakehead, CA 96051 (530) 238-2003 | shastacamping.com | lakeshor@snowcrest.net I-5: Lakeshore Dr Exit 702. W to stop sign, L on Lakeshore Dr, S 1 mi to park on L. "Overlooks the Sacramento Arm of Shasta Lake." Cabins. Hot showers. Laundry. Play area, arcade, horseshoes, fire pits, tables. Cable TV. Free WiFi. Pets allowed. Restaurant, lounge.





Lassen RV Resort



548-335 Old Hwy Rd | McArthur, CA 96056 (530) 336-5657 | lassenrvresort.com | lassenrvresort@gmail.com Hwy 299E, 85 mi E of Redding, 8 mi E of McArthur, to Old Hwy Rd, S 1.3 mi to gate. Secluded hideaway; big rig FHU campsites nestled among the trees, enjoy our pool & game area, golf at championship Fall River Golf Course or fish at nearby Fall River or Hat Creek. Open seasonally.



20433 Lakeshore Dr | Lakehead, CA 96051 (530) 238-2370 | shastarv.com | shastarv@aol.com 25 mi N of Redding. 11/2 mi S of I-5, Lakeshore Dr Exit 702. 71/2 acres of pine, poplar & pear trees. Hot showers, play area, horseshoes. Tent sites w/BBQs, fire rings, tables. Free WiFi. Private boat dock. Cabins

Shasta Lake RV Resort & Campground



World's largest tree, the General Sherman Tree, located in Sequoia National Park is over 275 feet tall, 36 feet in diameter and 102 feet around.

SHASTA CASCADE TRINITY

OLD STATION

Burney Falls 89 299 To Alturas Doty loop. N Ad To Susanville Lassen Park

Hat Creek Resort & RV Park

12533 Hwy 44 | Old Station, CA 96071 (**530**) **335-7121** | hatcreekresortrv.com

info@hatcreekresortrv.com

From I-5: Exit 662, turn R on Main St. Take A17 E, turns into SR-44. Go 28 mi, R into park. Come see our improvements! Providing all your recreational needs. Motel, cabins, RV & tent sites. Clubs, Groups welcome. Pet friendly. Free Wi-Fi. Open Apr 15-Oct 31.

MILL CREEK



The Village at Childs Meadow

41500 Hwy 36E | Mill Creek, CA 96061 (530) 595-3383 | TheVillageatChildsMeadow.com

info@TheVillageatChildsMeadow.com

Bike/hike/snowmobile. X-country ski rentals. Horse-camping. 15 min to 3 stocked streams. Cafe, inn and store are open year round, reduced winter hours. RV Park open seasonally.

17



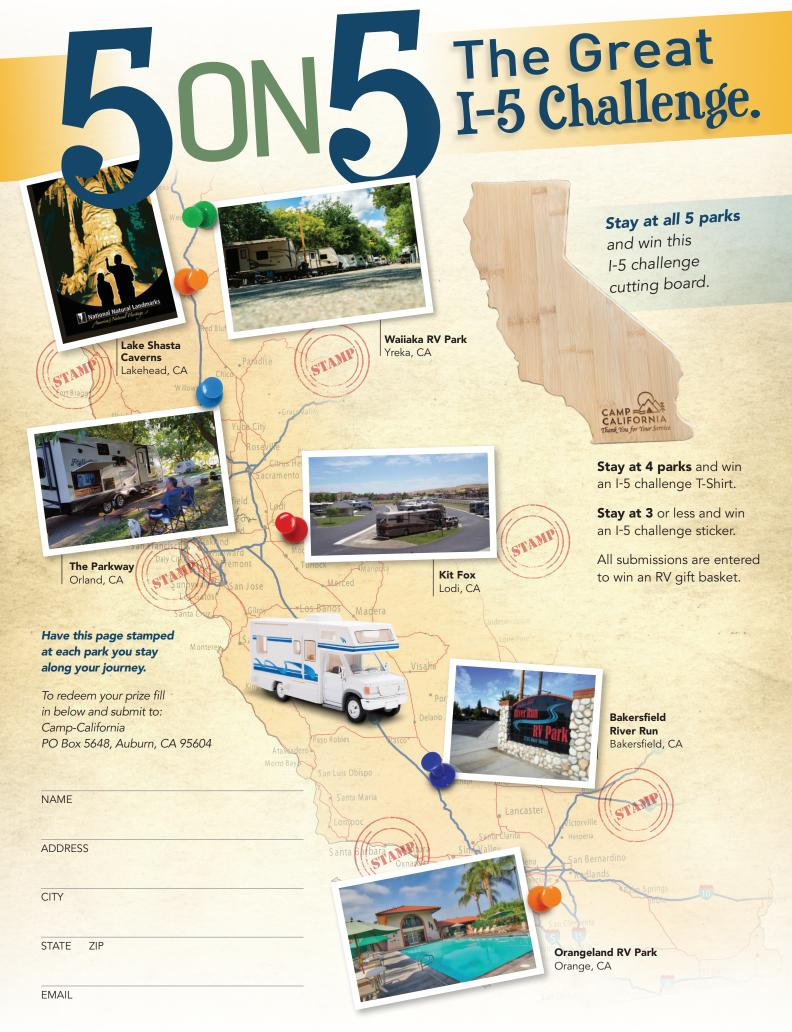
Interstate 5 cuts straight through the heart of Siskiyou – which also happens to be the perfect halfway point for an overnight stop on the drive between Portland and the Bay Area, or LA and Seattle. You'll know you're here when you get your first glimpse of majestic Mount Shasta – looming impressively near the freeway and visible from nearly every corner of Siskiyou. Mount Shasta provides four seasons of excitement from hiking and paragliding to skiing and snowshoeing, and the communities that surround it are quaint and welcoming.

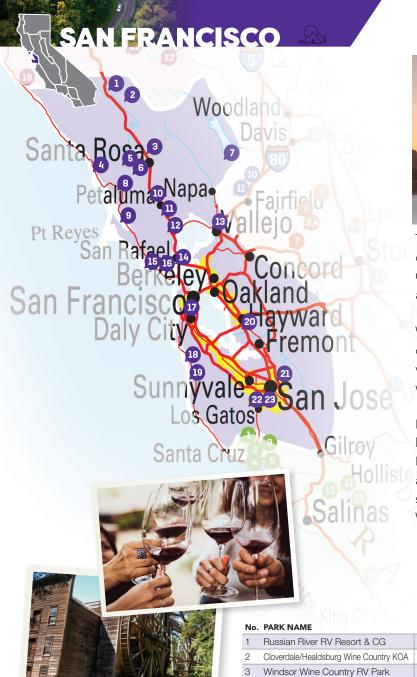
But there's so much more to Siskiyou than just its distinctive icon, and well worth a visit in its own right. It's a piece of god-touched country, brimming with easily accessible waterfalls, multiple federally-designated "wild and scenic" rivers, lakes, blue-ribbon trout,

steelhead and salmon fishing, excellent cycling, and craft food and drinks – much of it just minutes off the Interstate. Not much farther afield, Siskiyou lays claim to the Lava Beds National Monument, as well as the headwaters of the mighty Sacramento River and much of the length of the Klamath River – including the Lower Klamath and Tule Lake Basins that have some of the best bird congregations outside of Alaska. It's the kind of place where you can sleep on a train, visit a casino, eat homemade pies or just about catch steelhead from the deck of your RV. The people are friendly and the facilities are clean and safe, with ample room for even the biggest RV's. If you have never explored California's North then prepare for a treat because there is something here for the seeker in everyone.

Answer the call! Make an overnight in Siskiyou part of your journey.









The San Francisco region is an international tourist destination. Famous for such architectural landmarks as the Golden Gate Bridge, the Transamerica building, Coit Tower, as well as many Victorian houses that still stand today.

Walk along Fisherman's Wharf, relax and have some fresh hot clam chowder and sourdough bread. Take a ferry to Alcatraz, visit a museum or have a picnic in Golden Gate Park. You won't be at a loss of things to do!

Head south along the coast and visit quaint coastal towns like Half Moon Bay. The southern part of the San Francisco Bay region is home to the Silicon Valley and such tech giants as Google, Facebook and Apple. You will also find more shopping, fine dining, museums and curiosities like the Winchester Mystery House.

	3		ON	, Sala	PS WR.	, y,	, S	o de la companya de l	r L		04	FREE	,	250	,		TON!	
No.	PARK NAME	137	Way of the	TANEL STATES	PULL SWELL	W 1947 0 7	PEST OWN	100 TO			BIG ALON	N _{IF}	CAB/2	0,1/2,3,00	, St	142	PLAY TENDER	100 S 134
1	Russian River RV Resort & CG	0	30	•		•	•	•	•	•		•				•	•	•
2	Cloverdale/Healdsburg Wine Country KOA	85	50	•	•	•	•	•	•	•		•		•	•	•	•	•
3	Windsor Wine Country RV Park	62	50				•	•				•		•			•	
4	Casini Ranch Family CG	30	30	•	•	•	•	•	•	•		•	•			•	•	•
5	River Bend Resort	65	50	•			•	•	•		•	•	•			•	•	•
6	Mirabel Trailer Park & CG	45	30	•			•									•	•	
7	Canyon Creek Resort		30	•	•	•	•	•	•	•	•	•		•	•	•	•	•
8	Bodega Bay RV Park	63	50		•		•	•	•	•		•	•			•		•
9	Dillion Beach Resort					•	•		•			•						•
10	Wine Country Sonoma	154	50				•	•		•		•	•			•		•
11	San Francisco N/Petaluma KOA	141	50	•	•	•	•	•	•	•		•	•	•	•	•	•	•
12	Novato RV Park	69	50		•	•	•	•	•		•	•	•	•		•		•
13	Tradewinds RV Park	78	50		•		•	•				•	•			•	•	•
14	Olema Campground	26	50	•			•	•	•	•	•	•				•	•	•
15	Marin Park	70	50	•		•	•	•			•	•	•	•		•		•
16	Golden Gate Trailer Park	39	50				•	•				•	•			•		•
17	San Francisco RV Resort	132	50		•		•	•	•	•		•	•	•	•	•	•	•
18	Pillar Point RV Park	49	50			•						•	•			•		•
19	Pelican Point RV Park	75	50				•	•	•				•			•		•
20	Alameda County Fairgrounds	100	50		•		•	•	•	•		•				•		•
21	Garden City RV Park	43	50				•	•				•				•		•
22	Uvas Pines RV Park	40	50		•		•	•			•	•				•		•
23	Morgan Hill RV Resort & CG	19	30	•	•	•	•	•	•	•		•		•		•		•
24	Oak Dell RV Park	57	50			•	•	•				•	•			•		•



CLOVERDALE

Thousand Trails

RVontheGo.com

Russian River RV Resort & Campground

33655 Geysers Rd | Cloverdale, CA 95425 (707) 894-5335 | RVontheGo.com/California

russianriver@equitylifestyle.com

Hwy 101, exit at Geysers Rd. 1 mi ahead on R. On the banks of the Russian River, popular for kayaking, canoeing, rafting, trout fishing, swimming. Kayak rentals. Basketball, volleyball, horseshoes. Picnic area, beach, nature trails. Family center.

clovkoa@sonic.net

Cloverdale Wine Country KOA

1166 Asti Ridge Rd | Cloverdale, CA 95425 (707) 894-3337 | koa.com/campgrounds/cloverdale

101 exit Cloverdale. E to Asti Rd, L to First St, follow signs. In summer, use Asti exit. Sunny days/cool nights. Bird watchers, cyclists, star gazers, grape lovers. Nearby: River, Lake Sonoma, Redwoods, Coast. 79 mi to SF. Kids under 7 free.



Windsor Wine Country RV Park

8225 Conde Lane | Windsor, CA 95492

(707) 838-4195 windsorwinecountryrv.com

windsorrvpark@thomsenproperties.net

N Hwy 101: Take Shiloh exit. L to Conde Ln, go R. Past MH park on L. S Hwy 101: Take Central Windsor exit. Go R, get into far L lane, turn L. L again at stop. Close to Santa Rosa, SF, Sonoma, Napa. Day/Wk/ Mth rates.

DUNCANS MILLS





Casini Ranch Family Campground

22855 Moscow Rd | Duncans Mills, CA 95430

(800) 451-8400 | casiniranch.com | bookkeeping@casiniranch.com River RV & tent sites, vacation rentals, bunkhouse, trailers, cottages, cabins. 1+ mi of beach. Swimming, canoeing, kayaking.Pedal carts, kayak and watersport rentals. RV rally area. Playground. Summer hay rides and daily activities. WiFi.

FORESTVILLE



River Bend Resort

11820 River Rd | Forestville, CA 95436

(707) 887-7662 | RiverBendResort.net | rvsupport@riverbendresort.net From San Francisco: N on 101, River Rd exit, W (left) approx 11 mi on River Rd. From Eureka: 101 S to River Rd, turn W. In Russian River Valley, forests & vineyards. Ideal location for nature adventures or wine tasting. Overlooking the river, big rigs to 45'. Laundry, small store. Highest rated park in area. Good Sam.



Mirabel Trailer Park & Campground

8400 River Rd | Forestville, CA 95436

(707) 887-2383 | mirabelpark.com | mirabelpark@yahoo.com 101 N thru Santa Rosa, River Rd exit. L (W) on River Rd, approx 8 mi on R. Tents & RVs, boats & kayaks. Redwoods, shaded river, creek view spots. Showers. Wine tasting nearby. Family atmosphere. Family owned since 1958. Lowest rates on river. Open April- Oct. Resvervations accepted.

WINTERS



Canyon Creek Resort 22074 CA-128 | Winters, CA 95694

1-800-880-8039

Located below Lake Berryessa on Putah Creek, Canyon Creek Resort is a beautiful destination for all ages. This premier oasis is just 40 miles west of Sacramento, 30 miles east of Napa, and just a short drive from the Bay Area. Canyon Creek Resort is the Home resort for Private Camping members.

BODEGA BAY



Bodega Bay RV Park

2001 Hwy 1 | Bodega Bay, CA 94923 (707) 875-3701 | bodegabayrvpark.com

manager@bodegabayrvpark.com

Unspoiled beaches, world class fishing, mild climate, outdoor activities. Quiet, clean park, 50 years family owned. We can assist in organizing golf, fishing, wine tasting and other activities. Group facilities, rates available. RV storage. Quality service is our specialty.

DILLON BEACH

2



Dillon Beach Resort

1 Beach Ave | Dillon Beach, CA 94929 (707) 878-3030 | dillonbeachresort.com | stay@dillonbeachresort.com Located on 55 coastal acres between Marin and Sonoma near Tomales and Bodega Bay. Stay in one of our tiny homes or ocean view cabins. no RV camping, tiny home or cabin rental only.

ROHNERT PARK



Wine Country RV Park - Sonoma

7450 Cristobal Way | Rohnert Park, CA 94928 (707) 795-9333 winecountryrvparksonoma.com winecountryrvpark@gmail.com

7 mi S of Santa Rosa, 1 mi E of Hwy 101. Full hookups, 30/50 amp. Restooms/showers, laundry, rec room. Cable TV, Free WiFi. Pets allowed. Beaches, Sonoma Valley nearby. 3 mi to Graton Resort Casino. Open all year. Long term only

PETALUMA



San Francisco North Petaluma KOA

20 Rainsville Rd | Petaluma, CA 94952

(707) 763-1492 | petalumakoa.com | sfkoa@aol.com US 101, near Penngrove exit. 34 mi N of Golden Gate Bridge. 60 ac. farm setting. Redwoods, ocean beaches. SF tours 5/1-10/31. Petting farm, summer family activities. Nearby: Factory outlet, Six Flags, Sonoma Raceway, Graton Casino, Lagunitas Brewery, golfing, wine

Closest RV Park to San Francisco on the "Sunnyside" of the Golden Gate Bridge



5





86 sites with full hook-ups, swimming pool, laundromat & vending machines. Pet Friendly | Cable TV | Free Wi-Fi | RESERVATIONS RECOMMENDED

- Just Minutes from San Francisco, Wine Country, Sausalito, Muir Woods and much more
- Complete Tourist Information Maps, Brochures, Tours and Directions to make the most of your stay
- 10 Miles North of Golden Gate Bridge
- Stay where You Have the Best Bay Area Weather

Direct Bus & Ferry Service to San Francisco Within a 10-minute walk

DISCOUNT WINTER RATES-CALL!!!

888.461.5199 | MARINRVPARK.COM

2140 Redwood Hwy., Greenbrae, CA 94904

** Now Accepting Longterm RV's ** We Accept Group Reservations

SAN FRANCISCO

NOVATO



Novato RV Park

12 1530 Armstrong Ave | Novato, CA 94945 (415) 897-1271 | novatorvpark.com | novatorvp@aol.com

From Hwy 101, Atherton Ave/San Marin Dr exit. E on Atherton, R on Armstrong. Park on L. Convenient to San Francisco, Muir Woods, beaches, Napa & Sonoma wine country, Sonoma Raceway. 30 & 50 amp full hookups. Clean restrooms, showers, deli, free cable & WiFi. Call for info & reservations

WEST VALLEJO



Tradewinds RV Park

239 Lincoln Rd | West Vallejo, CA 94590

(707) 643-4000 | tradewindsrvpark.net | tradewindsrv@sbcglobal.net 5 mi to Six Flags! Cruise to S.F./Fisherman's Wharf via Vallejo ferry. Nearby: Napa Valley, Jelly Belly Factory, Sonoma Raceway. Spotless facilities. Long term rates, cable TV available. 1 hr daily free WiFi.

OLEMA



Olema Campground

10155 Hwy 1 | Olema, CA 94950

(415) 663-8106 | olemacampground.com

info@olemacampground.com

Next to Pt. Reyes Nat'l Seashore. Bird watch, hike, kayak or just relax on the beach. RV & tent sites in a rural setting. Bordering 65,000 acres of unspoiled park land & wilderness. Hour drive from San Francisco, Napa, Sonoma.

GREENBRAE





Golden Gate Trailer Park

2000 Redwood Hwy | Greenbrae, CA 94904 (415) 924-0683 | GoldenGateTrailerPark.com

office@GoldenGateTrailerPark.com

From S: 101 N over Golden Gate Bridge, 10 mi to Lucky Dr. R at stop to park. From N: 101 S to Fifer Ave. L on Tamal Vista Blvd, L on Wornum, L on Redwood Hwy. Close to ferry/bus routes, tourist info. Bird watching, restaurants. Auto rental arranged

PACIFICA



San Francisco RV Resort

700 Palmetto Ave | Pacifica, CA 94044 www.RVontheGo.com/California | info@sanfranciscorvresort.com From 280, Hwy 1 S, Exit 507 Manor/Palmetto. Go straight at end of ramp. At 4-way stop go straight. 2 blocks on the R. On the Ocean. Close to the City! Park your RV on a 60' high bluff overlooking the Pacific Ocean. Just minutes from San Francisco & the Pacifica Beaches.



FOR ACCESS TO EVEN MORE GREAT TIPS & LINKS!

DOWNLOAD THE DIGITAL EDITION TODAY!

Go to Camp-California.com and click on Get a Guide.

HALF MOON BAY



20 miles S of San Francisco on Hwy 1, 3 miles N of Hwy 92. Our park sits on the beach adjacent to a 6 mile walking and bike trail. Walk to restaurants, shops and Pillar Point Harbor. 30 minutes to San Francisco. No facilities. First come, first served.

Nestled right on the beach.

18



13

14

16

17

Pelican Point RV Park

1001 Miramontes Point Rd | Half Moon Bay, CA 94019 (650) 726-9100 | pelicanpoint.com

2½ miles South of Hwy 92 on Hwy 1. Terraced restful scenic sites, path to beautiful cove with sandy beach, surf fishing, beach combing. Deep sea fishing 7 miles. Golf adjacent to park, good restaurants. Weekly and long-term rates available.

PLEASANTON



Alameda County Fairgrounds RV Park 20

4501 Pleasanton Ave | Pleasanton, CA 94566 (925) 426-7600 | alamedacountyfair.com

RVCamping@alamedacountvfair.com

Take Hwy 680 S from 580 to Bernal, L on Valley, R at Gate 12. Easy Freeway Access. Come be our guest as you enjoy San Francisco 45 min away. 9 hole golf course, driving range, satellite horse wagering, fairground's numerous events.

SAN JOSE



Garden City RV Park

1309 Oakland Rd | San Jose, CA 95112 (408) 288-9481 gardencityrvpark.com

gardencityrvpark@sbcglobal.net

101 N, Exit 13th St/Oakland Rd. Go N for 2 blks, on L. 101 S, Exit 13th St/Oakland Rd, turn L at light, go N 2½ blks, on L. Centrally located in heart of Silicon Valley, just minutes away from downtown San Jose. Easy freeway access & conveniently located to many attractions.

MORGAN HILL



Uvas Pines RV Park

13210 Uvas Rd | Morgan Hill, CA 95037

Hwy 101: W on Tennant Rd, L on Butterfield which becomes Watsonville Rd, 3½ mi to Uvas Rd. N 1/5 mi. Look for sign on R. 80 acres, trees, creek. Quiet park. Clean restroom, extra large sites. Picnic tables, walking trails.

Calsin Tever!

(408) 779-3417 | uvaspines.com | info@uvaspines.com Nearby: San Jose, Santa Cruz, Monterey. Friendly staff.



Morgan Hill RV Resort & Campground

12895 Uvas Rd | Morgan Hill, CA 95037

(408) 779-6396 | RVontheGo.com/California

morganhill@equitylifestyle.com

Hwy 101 exit Tennant Ave, W 1 mi, L on Monterey Rd, right on Watsonville Rd. Go 3.8 mi to Uvas Rd, turn R. Entrance on L. Perfect home base for Central Coast attractions & wineries. Olympic-sized pool, mini-golf, shuffleboard, adult center, hiking, more.







MORGAN HILL

Oak Dell RV Park

12790 Watsonville Rd | Morgan Hill, CA 95037



LONG TERM STAY



25 Ken's Trailer Park

15959 E 14th St | San Leandro, CA 94578 | (510) 481-0691



Rosa Vista Trailer Park

1885 Santa Rosa Ave | Sanat Rosa, CA 95407 | (707) 544-6977



Vasco Mobile Home Park

6539 S Front Rd | Livermore, CA 94551 | (920) 447-0758

Let's Go Camping

Camping means something different to everyone. Yurts, cabins, and luxury RV campers may disagree with tenting, backpacking, and car-sleeping campers on what is the "best way" to camp. In reality, there is no right or wrong way to camp. Camping is a way to bond and reconnect with family and nature, with friends and the surrounding city. Camping can be a fun, alternative lodging option for an upcoming road trip or vacation, or long term housing while working far from home. Camping can be the splurge vacation of the year, or it can be a monthly trip to somewhere familiar. Camping is rapidly gaining popularity because of the versatility and people's desire to get away from the hustle and bustle of everyday life. At Camp-California, we obviously love camping, but we love all outdoor adventures; the absolute best way to enhance your upcoming

camping trip is to sprinkle some outdoor fun in your schedule. Hiking, biking, nature preserves, kayak rentals, wineries, river rafting, fishing... there are endless activities in California, all just a short trip from your cozy campsite waiting to be explored!

Don't know where to start? That's where we come in - Camp-California is pleased to offer a free eNewsletter, Around the Campfire, that offers ideas, destinations, campground recommendations, outdoor activities, and more. With everything from the best hikes in each region, to campgrounds with special holiday activities, Around the Campfire is the best way to stay in the know and surprise your kids, friends, or family with some fun activities and adventures during your trip!





Text CAMP to 33777 to subscribe





SAN FRANCISCO NORTH/PETALUMA KOA SAN FRANCISCO, NAPA VALLEY, SONOMA COUNTY, AND COASTAL BEACHES









Located in one of the most beautiful areas of the world, just a short drive north of the Golden Gate Bridge and minutes from local wineries and breweries. San Francisco North/Petaluma KOA is your ticket to exploring the North Bay area. Adults and kids alike will find plenty to keep them busy from the rock wall, jumping pillow, pool and spa, mega playground, banana bike rentals, horse shoe pits, bocce ball, and a nearby driving range and world class golf course.

Or jump on the new SMART train for a trip to the city of San Francisco then relax in the country at SF KOA. Located on the doorstep of Napa and Sonoma County wineries, giant redwoods, beaches, Six Flags Discovery Kingdom, Sonoma State University and Sonoma Raceway, SF KOA is the at the heart of the bay area happenings.

In the mood for some adult time? Take a tour of Lagunitas Brewing Company, visit artisan cheese farms, try your luck at the Graton Resort & Casino, or immerse yourself in shopping extravaganza at the Premium Outlet mall then return to Kamp and enjoy a family movie with the kids (seasonal).

With accommodations to suit every preference, San Francisco North/Petaluma KOA is your place to stay in the bay.

Come join the fun!

Boom and Bust: The Fading Legacy of California's Ghost Towns

California has no shortage of ghost towns. They can be found in every region, tucked away in the landscape or boldly on display as a tourist attraction. A few found at the bottom of manmade lakes can only be seen during a drought year. But where did they come from and where did they go?

California's early expansion began with the greatest mass migration of people the nation has ever seen. As these early settlers poured into the territory, small towns sprouted up as prolific as the California poppy and the landscape was forever changed. Hopeful prospectors came to find their fortune in gold, farmers came for free land, and others recognized an opportunity to make their fortune in commerce by providing much needed goods and services to these new residents. Folks put down roots, raised families, farmed, and opened businesses, allowing communities to grow and flourish for over a decade. The railroad made its way across the country connecting California to the prosperous east coast and a new way of life was born.

Mining was hard, and many recognized they would never achieve the fortune they hoped for so as new opportunities to earn a living became available, prospectors were swayed away from drudgery of the mining life.

As the mines dried up or became too costly to maintain and hydraulic mining became illegal many of the residents of these small towns opted to move on to bigger cities, or the fertile central valley to farm and raise families. There was no UHaul to help you move, so pioneers often packed what little they could into a wagon and left behind most of their possessions. Eventually, many of these small towns were abandoned or diminished to only a few residents and as such, the Ghost Town was born.

Not all of today's ghost towns were born from the mining industry. Alcatraz, for instance was once a thriving city with approximately 300 civilians and 275 inmates living on the island but was abandoned in 1963 after 29 years of operation. Hearst Castle, celebrating it's 100 years, was abruptly abandoned with nearly all the art and possessions intact when the owner was taken ill in the 1940's. Lastly, Pioneertown wasn't an actual city, but a western movie set abandoned when an interest in Westerns was replaced with war time sitcoms. These, along with the other towns on our list, provide a unique glimpse into California's rich history.

Six miles west of Redding sits a row of old, half-ruined brick buildings that was formerly the "Queen City" of Northern California's mining district. Shasta State Historic Park, often referred to as "Old Shasta" by locals, includes ruins along with some nearby roads, cottages, and cemeteries, all of which serve as reminders of the bustling activity that once took place in this former mining town. The County Courthouse has been restored to its original 1862 appearance and serves as a visitor center filled with historic California art. The courtroom, jail, and gallows have also been restored and furnished with many authentic 1860s items to interpret Shasta County's justice system during the gold rush. The Blumb Bakery was restored so weekend visitors can see 1870s baking styles and techniques in action. The park was unfortunately damaged by the Carr Fire in 2018, during which the elementary school was destroyed, and the brewery and cemetery damaged. Visitors can still enjoy Old Shasta and relive the gold rush era through the artwork on display and events hosted by the Shasta Historical Society, including Holiday in the Park, Shasta Heritage Day, and a reenactment of



Joaquin Miller's experiences living in Northern California during the 1850s, as told in his novel Life Amongst the Modocs. www.visitredding.com/shasta-statehistoric-park (530) 243-8194

In the misty redwood forests of Humboldt County sits the remnants of the unsettling abandoned town of Falk. Falk was built around the Falk lumber mill in 1884, and like other new townships during this time, grew and thrived unusually fast. Dozens of small communities became outposts deep in the forest for the men and women who logged the giant redwood trees to live. Unfortunately, when the Great Depression hit, the Falk lumber mill was forced to close in 1937. Since Falk was over an hour from Eureka, and life in the deep forest was very tedious, nearly all the residents abandoned the town. Now, the original homes are completely buried, and the only visible structures are a reconstructed barn at the end of a spooky trail. The selfguided tour starts about 50 yards down the trail and takes about an hour at 2-miles long. www.visitredwoods.com/listing/falkhistoric-logging-ghost-town/526/

CONTINUED ON PAGE 34





California's First National Heritage Area

Located between the San Francisco Bay and Sacramento, the Delta towns cast a certain magical spell upon visitors with cities and towns such as Walnut Grove, Isleton, Bethel Island, and Lodi. With its unique setting, gorgeous climate, and longstanding winemaking traditions, the Lodi Wine Country has the unofficial title of Zinfandel Capital of the World with world-class vineyards that produce forty-percent of the premium Zinfandel in the state.

Many of the Delta's towns have changed little from when they were founded, and proof of this area's rich heritage can be seen throughout the region. Delta solidified its place in California history in March of 2019 when it became California's very first National Heritage Area. NHAs are places were natural, cultural, and historic resources come together to form nationally important lived-in landscapes. The dedication of Delta's founding Chinese immigrants to building and maintaining the Delta's infrastructure during the Gold Rush has led to two-thirds of California's water coming from these rivers and confluences, and contributed the Delta's permanent mark on California history.

No. PARK NAME Snug Harbor Resort, LLC 77 50 30 Delta Shores Resort & Marina Delta Marina RV Resort 25 50 Eddo's Harbor & RV Park 40 50 Flag City RV Resort 180 50 Yogi Bear's Jellystone Park 50 Camp-Resort at Tower Park Sugar Barge RV Resort & Marina 114 30 •

WALNUT GROVE



Snug Harbor Resort

3356 Snug Harbor Dr | Walnut Grove, CA 95690 (916) 775-1455 | snugharbor.net | reservations@snugharbor.net Bridge Rte: Hwy 84 (Jefferson Blvd) from Sac. to Courtland Rd to Ryer Island Brdg. L on levee road. By Ferry: Hwy 12 to Rio Vista. Free ferry 2 mi N of Rio Vista. Go to Ryer Island, R 4½ mi. Waterfront sites w/ docks. Rent cabins, lease sites. Shady trees, sandy beach, family & pet friendly. Steamboat slough great fishing & boating.

ISLETON



Delta Shores Resort & Marina

601 Brannon Island Rd | Isleton, CA 95641 1-800-880-8039

The Sacramento River Delta is a popular vacation destination, and Delta Shores Resort & Marina is a premier family resort on the Delta and close to an abundance of activities and attractions.



RIO VISTA



Delta Marina RV Resort

100 Marina Dr | Rio Vista, CA 94571

(707) 374-2315 | deltamarina.com | deltamarina@comcast.net S on Second to Marina Dr. On the shore, some sites overlooking the Sacramento River. All sites have level concrete pads. Limited longer term sites. Restrooms w/hot showers. Complete nautical, gift store & marine repair. The Point Restaurant - 200 ft away.



Eddo's Harbor & RV Park

19530 Sherman Isle E Levee Rd | Rio Vista, CA 94571 (925) 757-5314 | eddosharbor.com

Off Hwy 160 btwn Rio Vista & Antioch. Great fishing on the San Joaquin River. Shady, Irg full hookup, 30/50 amp sites. Wi-Fi, launch ramp, covered berths, store, fuel dock, propane, laundry. Quiet getaway, approx. 50 mi from Sac or SF. Wk/Mo rates.

LODI





Yogi Bear's Jellystone Park **Camp-Resort at Tower Park**

14900 W Hwy 12 | Lodi, CA 95242

(209) 369-1041 | towerparkresort.com | reservations@towerparkresort.com Boating & camping. Shaded sites. Cabins. Boat slips/rentals. Banquet/ meeting facilities. Weekend LIVE music. Hot tub and pool. Playgrounds, mini golf, volleyball, jumping pillow, laser tag. Open all year.

LODI



BETHEL ISLAND

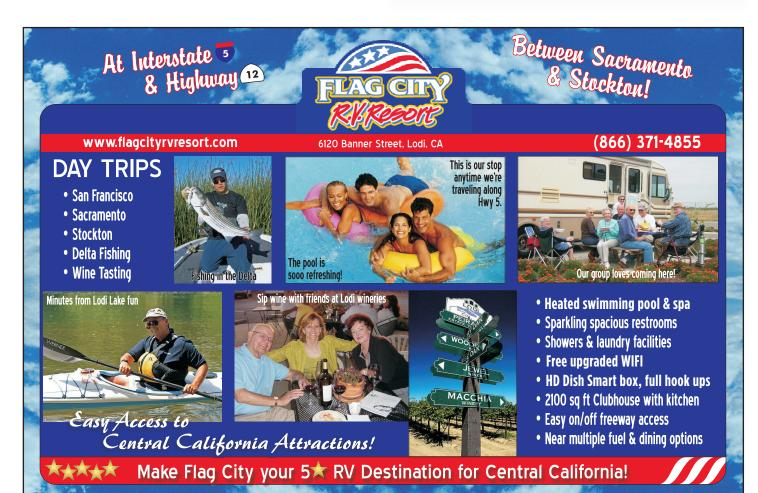


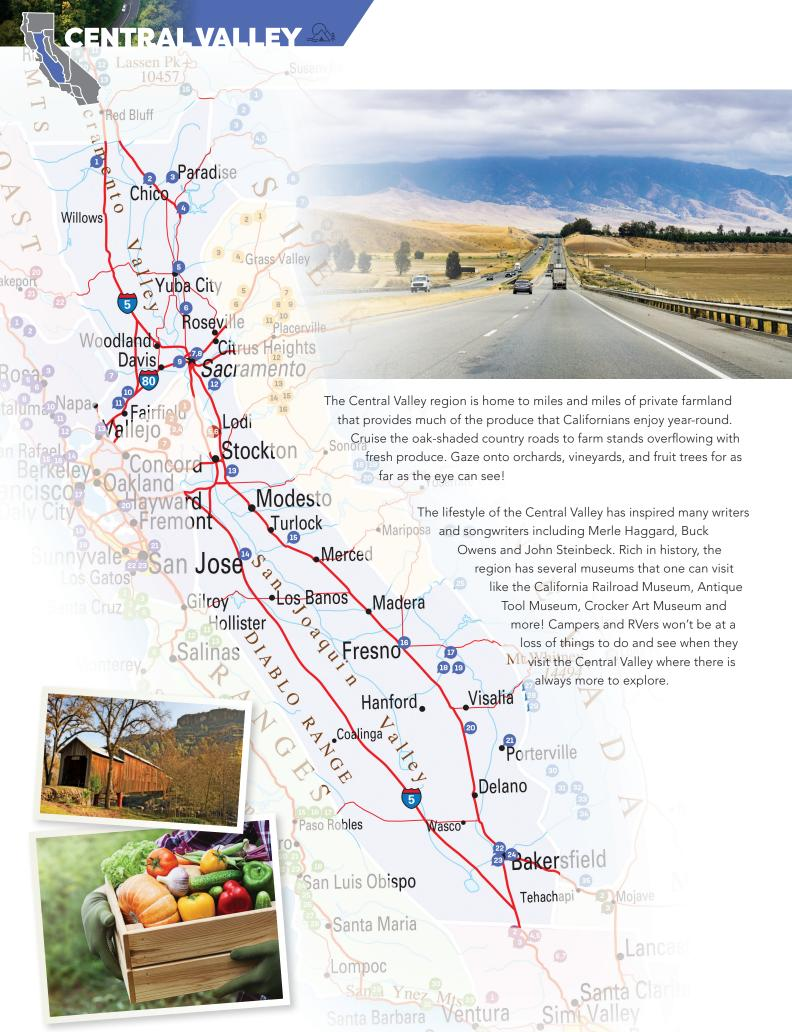
Sugar Barge RV Resort & Marina

1440 Sugar Barge Rd | Bethel Island, CA 94511 (925) 684-9075 | sugarbarge.com rvsugarbarge@comcast.net From W: I-80E to Hwy 12E, to 160S to 4E-Brentwood. From NE: I-5S to Hwy 12W to 160S to Hwy 4E-Brentwood. From Bay: I-80E to Hwy 24E to I-680N to Hwy 4E-Brentwood. R on Hwy 4E-Main St-Oakley, L-Cypress Rd, L-Bethel Island Rd, R-Gateway, L-Piper, R-Sugar Barge Rd. Delta Getaway. Clean park. RV rentals. Marina. Bar/grill.



There are more than 300,000 tons of grapes grown in California annually and more than 17 million gallons of wine produced each year.







- Fritzs Wei Cone - Pull The Wall BG PG FRENQLY 1 FULTHORDS - Lange Com PEAR POUN Sometry 9M500>1 • 50 • • •

•

•

.

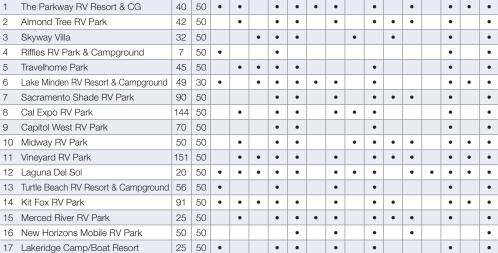
• • • • • • •

•

•



No. PARK NAME



• • • •

•





ORLAND

19

20

22



Viking RV Park

Kings River Resort

Sun & Fun RV Park

Deer Creek RV Park

23 Bakersfield RV Resort

24 Orange Grove RV Park

Bakersfield River Run RV Park

The Parkway RV Resort & Campground

49 30

95 50

6 50

78 50

121 50

215 50

200 50

6330 County Road 200 (Newville Rd) | Orland, CA 95963 (530) 865-9188 | theparkwayrv.com | info@theparkwayrv.com I-5, Exit 619 (Chico/32). W to Black Butte Lake. ½ mi on R. 70' pullthrus, tent sites. Children, groups, pets welcome. Showers, laundry. Pool, clubroom. Store. Taste the "Bounty of Glenn County" in our

CHICO



Almond Tree RV Park

3124 Esplanade | Chico, CA 95973

(530) 899-1271 | almondtreervandstorage.com | rvpark@chico.com Hwy 99 take Eaton Rd exit, go W ½ mi, then turn L. Go ½ mi S, park is on L. Chico's premier RV Park. Enjoy quiet & relaxation. Large club house for clubs. Pool. Shoppers enjoy our regional mall as well as the downtown areas. Close to Cal State Univ. Chico. Tour Guide available for excellent salmon fishing & scenic river tours. Good Sam park.

PARADISE



Skyway Villa MH & RV Park

7726 Skyway Dr | Paradise, CA 95969 (530) 877-1350 | skywayvillarvmhp@gmail.com

From Hwy 99, turn E on Skyway, Paradise turnoff. Go approximately 12 miles. Park on R. We are nestled in the heart of the city of Paradise in a park like setting. We are walking distance to all amenities. Cable TV hookups included in monthly rental.

OROVILLE



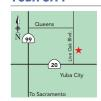
Riffles RV Park & Campground

4488 Pacific Heights Rd | Oroville, CA 95965 (530) 534-5550 | facebook.com/Riffles-RV-Campground-14363243567

Beautiful, quiet park on Feather River across from Oroville Wildlife Area. Salmon, steelhead fishing. Recreation opportunities in river. Lake Oroville-10 min. Canoe, kayak rentals, boat launch. Showers. RV storage. Wedding/Reunion facilities.

YUBA CITY

. .



Travelhome Park

•

1257 Live Oak Blvd | Yuba City, CA 95991 (530) 674-8910 | travelhomepark.com | travelhomepark@att.net North Hwy 99 to Queens. Right at Queens, R to Live Oak Blvd. Hot showers, accommodate large rigs. Large shade trees, quiet. Open all year. Reservations accepted. Close to downtown and shopping. Good

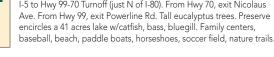
NICOLAUS



Lake Minden RV Resort

1256 Marcum Rd | Nicolaus, CA 95659 (530) 656-2700 | RVontheGo.com/California

I-5 to Hwy 99-70 Turnoff (just N of I-80). From Hwy 70, exit Nicolaus





Almond Tree Oasis

4

41191 S Glenn Ave | Coalinga, CA 93210

(559) 935-0711 | www.Almondtreeoasispark.com

manager@almondtreeoasispark.com

Our slogan is YOUR FRIENDLY I-5 OASIS and we pride ourselves in providing you with overnight and extended stay comfort. Safety, a clean environment, friendly service, and a quiet stay that will leave you rested and ready to resume your journey, is our primary goal.

CENTRAL VALLEY

SACRAMENTO





Cal Expo RV Park

8 Corner Ethan/Hurley Way | Sacramento, CA 95815 (916) 263-3187 | calexpo.com | rvpark@calexpo.com From Hwy 50: Howe Ave exit N, L on Hurley Way, L on Ethan Way. From Bus 80 Exposition Blvd exit, E to Ethan Way, R. On SE corner of Cal Expo. Easy access to Bike Trail. Near American River, restaurants, downtown Sac. Cal Expo events. Big Rig Friendly.

WEST SACRAMENTO



Capitol West RV & Mobile Home Park

715 Glide Ave | West Sacramento, CA 95691 (916) 371-6671 | capitolwestrv.com

capitolwestrvpark@thomsenproperties.net From I-80: Reed Ave exit, turn R. R on Harbor Blvd, L on W Capitol Ave, L on Glide Ave. From I-50: Harbor Blvd exit, turn R on W Capitol Ave, L on Glide Ave. Large full hook-up sites, parking & patio area. Free WiFi. Close to downtown. Easy freeway access. Daily, weekly, and

VACAVILLE



Midway RV Park

monthly rates available.

4933 Midway Rd | Vacaville, CA 95688 (707) 446-7679 | midwayrvpark.com

From Jct of I-80 and I-505 go 2½ mi North on I-505, then ¼ mi E on Midway Rd. Large shaded pull-through sites are big rig friendly. Sparkling pool, clean restrooms and laundry, play area for kids, picnic area for all. Pets are welcome, off leash area available.



Vineyard RV Park

4985 Midway Rd | Vacaville, CA 95688 (866) 447-8797 | vineyardrvpark.com

reservations@vineyardrvpark.com

Exit I-80 or I-505 at Midway Rd, 3 mi N of Vacaville city center. Between San Francisco & Sacramento. Wine country, Six Flags, Jelly Belly Factory nearby. 5 min to Outlet Stores. Clean, quiet, Irg sites, 50 amp. Free WiFi for overnighters. Res. recommended. Open all year.

WILTON



Laguna Del Sol

8683 Rawhide Lane | Wilton, CA 95693

(916) 687-6550 | lagunadelsol.com | office@lagunadelsol.com Hwy 99, 4 mi N of Galt, Dillard Rd Exit 281,10 mi E, turn L on Quince Ln, ½ mi. Road ends at park. One of the largest, most modern resorts of its kind in the world. 227 acres, 25 ac. lake, restaurant, dlx club house, lodging, 4 pools, 3 spas, tennis, pickleball, health club & more.

MANTECA



Turtle Beach RV Park

703 Williamson Rd | Manteca, CA 95337 (209) 239-0991 | RVontheGo.com/California

turtlebeach_manager@equitylifestyle.com

I-5 to Hwy 120E, 3 mi to Airport Way, R on W Woodward Ave becomes Williamson Rd, continue to end. On the San Joaquin River. Sport fish or relax in your favorite camping chair. Bankside fishing, boat launch, fish cleaning stations, lodge. Great stop if you're traveling I-5.

PATTERSON



DELHI



Merced River Resort

7765 Campground Rd | Delhi, CA 95315

(209) 634-6056 | mercedriverrvresort.com | mercedrv@hotmail.com On the Merced River. South of Delhi, North of Merced. Collier Rd exit to Campground Rd, South to park. Big rigs, groups & clubs welcome. Large dog park, WiFi, Satellite TV, pool, clubhouse & great fishing.

FRESNO



New Horizons Mobile RV Park

3147 W Olive Ave | Fresno, CA 93722 (559) 275-0154 | fresnomobilehome-rvpark.com

debbiwright@gmail.com

Great access to 180, 99, 41. Quiet, peaceful, country setting Shaded grassy area. Pool, laundry, clubhouse, horseshoes, BBQ. Yosemite, Kings Cnyn, Sequoia Redwoods 1 hr away. Fine & casual dining, theatres, shopping, Tower District, Roeding Park Zoo, downtown Fresno, casinos nearby. Day/Wk/Mo rates.

16

SANGER

10

Ш

13



Lakeridge Camping & Boating Resort

30547 Sunnyslope Rd | Sanger, CA 93657

(559) 787-2260 | lakeridgecampground.com

lakeridgecampground@gmail.com

Jct SR 180 & Piedra Rd, N 8.6 mi on Piedra Rd, E 4.7 mi on Trimmer Springs Rd, SE 1 mi on Sunnyslope. Between Yosemite/Kings Canyon Sequoia Park. On Pine Flat Lake. Boat, fish, water ski. Walk to marina. Clean restrooms/showers. Open all year. Free WiFi.

KINGSBURG



Viking RV Park

501 W Kamm Ave | Kingsburg, CA 93631 (559) 897-2153 vikingrvpark.com

20 minutes South of Fresno on Hwy 99 at Kamm Avenue, exit 114. EZ access to Hwy 99, Sequoia & Yosemite National parks. 50% discount to: AAA, Passport America, SKP & Enjoy America. Seniors & Active Military discounts. Park under shade trees, safe, well maintained park.



(559) 897-0351 | kingsriverresort.com | stay@kingsriverresort.com From Hwy 99, Sierra Exit 112, E approx 3 mi. R on Rd 28, follow signs. Finest riverfront RV resort in California. Big Rig friendly, huge green grass sites, large shade trees, huge pull thrus can park vehicle & boat, large clubhouse, entrance gate, fitness room, river launch ramp, RV & boat storage, private and quiet.



TULARE



Sun and Fun RV Park

1000 East Rankin Ave 200 | Tulare, CA 93274

(559) 686-5779 | sunandfuntulare.com | info@sunandfuntulare.com FHU, paved patios. Some w/tables, BBQ. Restrooms/showers, laundry, pool, spa, playground. Free WiFi and DirecTV. Leashed pets ok. Dog run. Golf, restaurants, stores nearby. Day/Wk/Mth rates.

PORTERVILLE



Deer Creek RV Park

21 10679 S Main St | Porterville, CA 93257 (559) 781-3337 | campingfriend.com/DeerCreekRVPark From Bakersfield: Hwy 65 N. Past Terra Bella, R on Ave 112, R on Main St. From Hwy 99: Hwy 190 E to Hwy 65, S 4 mi. L on Ave 112, R on Main St. Giant Sequoias, casino, antiques, swap meet nearby. Picnic tables, BBQ, rec room, dance floor, horseshoes, volleyball. 35' x 70' pull thrus. GOOD SAM PARK - FANTASTIC FOR RV CLUBS!!

BAKERSFIELD







5025 Wible Rd | Bakersfield, CA 93313

(661) 833-9998 | BakRV.com | frontdesk@bakrv.com From Jct Hwy 99 & Panama Ln, go W on Panama Ln, then N on Wible Rd, on L. RV luxury in Central California. 70 pull thrus, Irg grassy areas. Come enjoy breakfast, lunch and dinner at our on site restaurant the Crest Bar & Grill. Relax by our cozy fireplace or sparkling resort pool and hot tub.

"This park definitely gets a 10! Nice big sites with grass and patios. Nice pool, laundry, very clean and cookies every day at 3pm!" - Happy Guest



LONG TERM STAY



20

Bel Air MH RV Park

10954 Hanford Armona Rd | Chandler, CA 93230 | (559) 582-9692



King Island Resort

21334 W St Rt 4 | Byron, CA 94514 | (209)477-5364



Islander Mobile RV Park

20801 S Woodward Ave, Manteca, CA 95337 | (209) 823-2356



Butte Grande Mobile Home Park

1405 Hwy 99 | Gridley, CA 95948 | (916) 683-2439



Suncrest Village RV Park

2555 Jewetta Ave | Bakersfield, CA 93312 | (661) 589-2438



With all the rivalry between NorCal and SoCal have you ever paused to consider a place where north and south to come together in perfect harmony? Likely not, but such a place does exist and if you blink you just might miss it.

If you have ever traveled along highway 99 from Merced to Fresno, you have passed this inconspicuous California landmark. The Pine and the Palm stand together in unison representing the center of California and their symbolism cannot be mistaken.

The majestic pine (Himalayan deoder cedar)[1] represents the entrance to Northern California where the pines touch sky and mountain peaks abound.

The feathery palm (Canary Island date palm)[1] opens the door to Southern California where the sun shines daily and the beaches sparkle in the golden light.

How these two friends became united is shrouded in mystery. Some say that they were part of an improvement project of the Leyh family's store and rental cabins. Others believe they were planted by the students of Fresno Normal School (now California State University Fresno), however there is no documentation to confirm either story. [1] It is however, believed that the pine and the palm were planted in the 1920's along what was then the only route between Mexico and Canada. Most believe that at the time the planters assumed they were marking the very center of the state. (With the assistance of modern surveying equipment, we now know that the center is 45 miles north east in North Fork.)

However, they came to be we do know they are a much-loved symbol of the Golden State. Public outcry saved the trees from destruction when highway 99 was scheduled for updates and a new pine was planted when the original toppled due to a storm in 2005.

You can find the trees in the median of highway 99 between exit 146 and 147 in Madera County. The latitude and longitude coordinates of their location are 36.904368, -120.000806. [1]

[1] - Duane Hall; A Geographer's Scrapbook

WELCOME TO BAKERSFIELD

THE SOUND OF

Something Fun



THE SOUND OF ASTES

Bakersfield is famous for its many Basque restaurants, but it also has very diverse dining options. Thrillist.com named local eatery Nuestro Mexico as serving the "Best Tacos in the State of California." Area restaurants have hosted visits from both Alton Brown and Guy Fieri from the Food Network. Bakersfield is also home to the last Woolworth's lunch counter still operating in the United States. If you're in the mood for Mediterranean, have a craving for calamari, or even a hankering for a hamburger, Bakersfield has a restaurant to suit your taste.



THE SOUND OF EntertainMent

California's ninth largest city is full of things to see and do, with live music, comedy, museums, family fun spots and more. Bakersfield is also the racing capital of California with four of the most active raceways in the state. There are a number of live playhouses in the city if you want to catch a live performance. With live music almost every night of the year at Bakersfield's many venues, there's always something happening in Bakersfield. Looking for a unique movie-going experience? We have two movie theaters with a full restaurant menu and bar with in-theater service.



THE SOUND OF Family Fun

Wallethub.com named Bakersfield the number one city for family entertainment. That's no surprise considering all of the family-friendly venues and attractions in Bakersfield. Camelot Park has an arcade, go karts, bumper boats, mini golf and more. The BLVD has bowling, laser tag, a ropes course, arcade games and great food. Flight Fit N Fun has wall-to-wall trampolines, climbing structure and a ninja course. Dewar's Ice Cream and Candy Factory has been serving delicious treats for more than 100 years and they give factory tours. California Living Museum (CALM) is home to more than 250 animals native to California.



THE SOUND OF Culture

Explore the Bakersfield Art Trek and discover a walking tour of almost 100 pieces of public art and galleries in the downtown Arts District. On the first Friday of every month the downtown streets abound with fun experiences at the First Friday Art Walk. There is art, live music, and more. Every October the Bakersfield Museum of Art hosts the annual weekend-long Via Arte Italian Street Painting Festival, turning a parking lot into a beautiful temporary art gallery.

Bakersfield

The Place To Stay

River Run





RV Park (661) 377-3613 3715 Burr Street Bakersfield, CA

www.RiverRunRVPark.com

Local Favorites:

- · Hungry Hunter Steakhouse
- Rusty's Pizza (Delivery)
- Covenant Coffee (5 miles)
- Benji's Basque Restaurant (1/2 mile)
- Rosemary's Family Creamery
- Studio Movie Grill (4 miles)
- Salty's BBQ Rosedale (4 miles)

Buck Owens Blvd. Attractions:

- Buck Owens Crystal Palace
- Temblor Brewing
- The BLVD
- Flight Fit N Fun

The Marketplace Bakersfield:

- Over 50 Food, Shopping and Entertainment choices including:
- Edwards Cinema
- Lengthwise Brewing
- Rockin Crawfish
- Color Me Mine
- And Much More!



Looking for some adventure in the great outdoors? Bakersfield has everything from hiking, biking, fishing, boating and more. The Kern River Parkway Trail is a 30 mile paved path that runs through the city. The mighty Kern River offers whitewater world-class rafting experiences for everyone from beginners to experts with Class I to Class V rapids. Just south of the city, the Wind Wolves Preserve is the west coast's largest non-profit preserve with bird watching hikes. Wild Wolves also hosts night hikes and movies in the canyon, a fun way to enjoy the great outdoors.



The Bakersfield Sound is a sub-genre of county music that got its start in the honky-tonks and dance halls in the area. Musicians like Buck Owens and Merle Haggard made our own brand of music world famous. In the mid 1990's another group of musicians from Bakersfield went on to create their own unique sound and performed in packed arenas around the world- you know them as KORN. Bakersfield is also known for its large scale, annual Jazz Festival and its weekly, free Jazz Workshop every Tuesday night. The music of Bakersfield sounds like a good time.



THE SOUND OF Something Better

Discover the sounds of Bakersfield's music, festivals, food, events, and more. VisitBakersfield.com is all you need for tips on what to see and do in California's ninth largest city, 24/7, on any device.





Send in your kid's completed activity page and receive a FREE Camp-California t-shirt! (While Supplies Last)

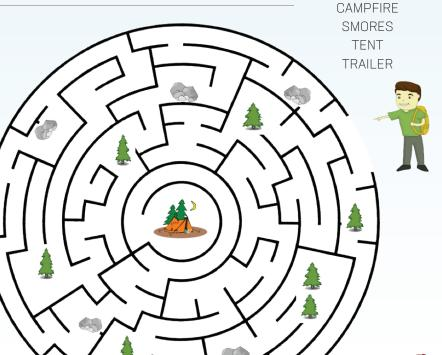
PARENT/ADULT NAME

PARENT/ADULT EMAIL

YOUTH T-SHIRT SIZE

MAILING ADDRESS

С	N	Α	D	V	Ε	N	Т	U	R	Ε
Α	Α	Н	- 1	K	- 1	N	G	В	Т	Т
J	Т	М	С	0	R	D	Р	Е	Α	R
S	U	R	Р	S	Α	Т	N	F	1	Α
Υ	R	Ε	В	F	N	Т	U	- 1	N	- 1
K	Ε	Q	М	Α	I	С	F	R	R	L
0	L	С	G	М	Z	R	I	Ε	0	Ε
F	-1	S	Н	-1	N	G	Ε	W	F	R
K	I	J	Ε	L	V	Н	D	0	I	L
R	W	Α	F	Υ	G	М	I	0	L	W
S	M	0	R	Ε	S	Н	Υ	D	Α	N
L	Р	X	G	N	I	Р	М	Α	С	Q



FIREWOOD **FAMILY CAMPING ADVENTURE**

HIKING FISHING **NATURE** CALIFORNIA

Find and check off everything on this list during your adventure and get a FREE T-SHIRT!

- □ Barn
- □ Dog
- □ Horse

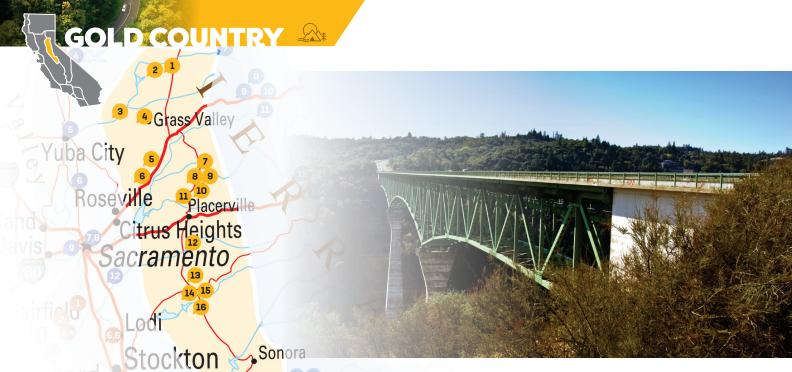
- □ Speed Sign
- □ Forest

- □ Rest Area

- □Bridge
- □ Deer
- □ Train

- \square Cow
- □ River
- □Lake





Madera

Modesto Turlock The adventure of the Old West is alive with winding trails to hike, bike horseback ride, caverns to spelunk and native wildlife to watch. The region also boasts an abundance of lakes and rivers fed by Sierra runoff that offer many opportunities to go whitewater rafting, tubing, boating and fishing.



Little towns nestled in the foothills along Highway 49 are hidden like the nuggets of gold that brought many to the area. Here, the state's past, present, and future merge into one unforgettable destination. Come see the new generation of pioneers, farm-to-table restaurants, or pan for gold like a true 49er.





			13	o (-	ZY.	, k	ř	S	s,		4		5	, O	<i>y</i> 2.		\$	N
No.	PARK NAME		My 300 ton	SUM AND	PW. CRS WELL	, O,	PESTO ME	1 N N N N N N N N N N N N N N N N N N N		* 3°	BIG ROW	WALLER	2/88/2	7/2 × 00	, St.	PETER	N. J. J.	KEAP OW
1	Lake Francis Resort	38	50	•	•	•	•	•	•	•		•		•		•	•	
2	Lake of the Springs RV Resort & CG	76	30	•		•	•	•	•	•		•		•		•	•	•
3	Collins Lake Recreation Area	3	30	•	•	•	•	•	•		•	•				•	•	•
4	Inn Town Campground	12	50	•	•	•	•	•	•		•	•		•		•		•
5	Auburn Gold Country RV Park	66	50	•	•	•	•	•	•	•	•	•		•	•	•	•	•
6	Loomis RV Park	79	50		•		•	•				•	•	•		•	•	•
7	Camp Chiquita Campground	32	50	•			•	•								•	•	•
8	Ponderosa RV Resort & CG	0	50	•	•	•	•		•	•		•		•		•		•
9	Camp Lotus			•	•	•	•		•	•		•						•
10	Coloma Resort	40	50	•	•	•	•		•	•	•	•		•		•	•	•
11	49er Village RV Resort	329	50		•	•	•	•	•	•		•	•	•	•	•	•	•
12	Gold Strike Village	34	30	•			•	•	•	•		•	•	•		•		•
13	Angels Camp RV & Camping Resort	65	50	•	•	•	•	•	•	•	•	•		•		•	•	•
14	Marble Quarry RV Park	75	50	•	•	•	•	•		•	•			•		•	•	•
15	49er RV Ranch	45	50				•	•	•	•	•	•	•			•		•
16	Three Links Camp	20	30	•	•		•	•				•		•		•		•
17	The RV Park at Black Oak Casino Resort	85			•		•	•		•	•			•	•	•		•



DOBBINS



Lake Francis Resort

13919 Lake Francis Rd | Dobbins, CA 95935 (530) 692-1700 | lakefrancisrv.com | info@lakefrancisrv.com From Marysville 12 mi E on Rt 20, 12 mi N on Rt E21 (Marysville Rd). 7 mi E on Rt E20 (Marysville Rd) to Dobbins, ¼ mi S on Lk Francis Rd. Shade, fire rings, cabins, group camping. Old West Town, creamery, restaurant, Irg hall w/fireplace. Store, playground, horseshoes, baseball, basketball, v-ball. Open 4/15-10/15.

OREGON HOUSE



Lake of the Springs RV Resort

14152 French Town Rd | Oregon House, CA 95962 (530) 692-1612 RVontheGo.com/California From Marysville: Hwy 20 E 11 mi, L on Marysville Rd, 11 mi, R-still on Marysville Rd, 2.8 mi to Oregon House, L on French Town Rd 1.2 mi to park. 950 ac. in the foothills. Private, 120 ac. lake offers fishing, swimming & boating. Boat rentals, pan for gold, view wildlife. Pool,

BROWNS VALLEY



Collins Lake Recreation Area

tennis, basketball, more,

7530 Collins Lake Rd | Browns Valley, CA 95918 (530) 692-1600 | www.collinslake.com | info@collinslake.com 12 mi E of Marysville on Rt 20, then 10 mi N on Rt E-21. A rare find!! Clean, safe family camping experience. Shaded lakefront sites w/ hookups. 1,600 ac. lake & rec area. Hot showers, Irg sandy swim beach, playground, marina, store, great ice cream! Famous for trophy trout & bass. Great fishing. Call for reservations.

NEVADA CITY



Inn Town Campground

9 Kidder Court | Nevada City, CA 95959 (530) 265-9900 | inntowncampground.com info@inntowncampground.com

Located at rear of NV CO Narrow Gauge RR Museum parking lot. Family friendly. Full hookup sites, glamping tents and camp sites. The Commons, a 3000 sq ft communal building offers a ktichen, dining rm, living rm w/TV, foosball, ping pong & more. Pool.

AUBURN





GEORGETOWN



Camp Chiquita Campground

9092 Wentworth Springs | Georgetown, CA 95634 (530) 333-4673 | chiquitarv.com | campchiquita@live.com From Auburn or Placerville take Hwy 49 to Hwy 193 to Georgetown (approx 17 miles), take Main St/Wentworth Springs approx 7 miles. 40+ acres to enjoy hiking & sightseeing which borders National Forest. No reservations, no large rigs. Full hook-ups available year round. Partial hook-up and tent camping available May - Nov.

2



Camp Lotus

5461 Bassi Rd | Lotus, CA 95651

(530) 622-8672 | camplotus.com | camplotus@innercite.com Hwy 49 (from Placerville) to Lotus Rd. L 1 mile to Bassi Rd. 1 mile to park on R. Fronts S. Fork of American River, 3mi from Coloma. 43 campsites & 4 cabin units on 23 acres. 30 amp & 50 amp. Deli, showers, & convenience store, along with nearby hiking, wildflowers, & river watching. Weddings, family reunions, & events. No pets.



Ponderosa RV Resort

7291 State Hwy 49 | Lotus, CA 95651 (530) 642-5830 RVontheGo.com/California

ponderosa_manager@equitylifestyle.com From Hwy 50: Ponderosa Rd exit at Shingle Springs. Go N. R on N Shingle Rd (becomes Lotus Rd). L at Hwy 49. Cross bridge, park on R. Classic resort along the American River. Launch kayaks, rafts onsite. Pool, volleyball, horseshoes, bocce ball. Clubhouse and picnic area. Near Marshall Gold Discovery State Park, wineries.

COLOMA



(530) 621-2267 | colomaresort.com | info@colomaresort.com Riverfront camping. RV, tent sites, cabins. Gold panning, hiking, whitewater rafting, kayaking, river tubing, fishing, swimming pool. Wineries, golf nearby. Pet friendly. Gated grounds.

PLYMOUTH



49er Village RV Resort

18265 Hwy 49 | Plymouth, CA 95669

(209) 245-6981 | 49ervillage.com | information@49ervillage.com From Jct Hwys 16 & Hwy 49, 1 mi N on Hwy 49. In Gold/Wine country. Full hook-ups. Free WiFi. Pool, spa, billiards, horseshoes. Cafe/gift shop. Clubs/reunions/rallies/pets welcome. Rentals, seasonal sites, storage. ADA restrooms/showers/laundry.



Gold Strike Village

1925 Gold Strike Rd PMB 658 | San Andreas, CA 95249 (209) 754-3180 | travelgoldstrike.com

manager@goldstrikevillage.com

Hwy 12 from Stockton/Lodi to Jct. W Hwy 49. L on Hwy 49, 1.8 mi to Gold Strike Rd, R 1/2 mi. Onsite gold mine/relics. Hot showers. Pool, horseshoes, shuffleboard, hiking. Free Wi-Fi. RV storage. Near: Historical sites, caves, wine tasting, river rafting.



Angels Camp RV Resort

3069 S Hwy 49 | Angels Camp, CA 95222

(209) 736-0404 | angelscamprv.com | office@angelscamprv.com 2 mi S of Angels Camp. Family park. FHU, pull-thrus, cabins, tenting, kitchen pavilion. Seasonal pool, playground, v-ball, horseshoes, dog park. Gold Rush towns, wineries, golf, fishing, ski nearby. Good Sam,



COLUMBIA



Marble Quarry RV Park

11551 Yankee Hill Rd | Columbia, CA 95310 (209) 532-9539 | marblequarryrvpark.com

info@marblequarryrvpark.com

Hwy 49: Parrotts Ferry Rd 1½ mi to Columbia St, R. ¼ mi to Jackson St, R ½ mi E. Full hookups, tents. Pool, play yard, horseshoes, v-ball, shuffleboard, lounge, laundry. LP gas. Trail to Columbia SP. Clubs/ Groups/Family/Pet friendly. AAA. Open all year.



49er RV Ranch

23223 Italian Bar Rd | Columbia, CA 95310 (209) 532-4978 | 49rv.com | stay@49rv.com

From Hwy 49 take Parrotts Ferry Rd 1½ mi, R at Columbia St, ¼ mi to Pacific St, L 1 blk. R on Italian Bar Rd, 1/2 mi to park on R. Showers, ice, phone, store, RV supplies, LP gas, security. OLD RANCH HOSPITALITY - gold rush setting. Seniors/clubs welcome, RV storage, Good Sam/ AAA approved.

MI-WUK VILLAGE



Three Links Camp

21950 Hwy 108 | Mi-Wuk Village, CA 95346 (209) 586-5500 | caioof.org/three-links-camp

3linkscamp@gmail.com

From Jamestown on CA 108, continue for 20 miles. Look for white camp sign on rt, 2-3 miles past Mi-Wuk Village. Right on 3 Links Rd 1/2 mile to Camp. Open year round on 25 ac in the Stanislaus National Forest. RV hookups, tent sites and dormitories. Enjoy the pool, outdoor amphitheater, and multipurpose building during your stay.

16

TUOLUMNE



The RV Park at Black Oak Casino

19400 Tuolumne Rd N | Tuolumne, CA 95379 www.blackoakcasino.com | info@blackoakcasino.com Take East Hwy 108 to Sonora. Take Mono Way exit off 108, then R on Mono Way to Tuolumne Rd, turn R. Follow signs 8 mi to Black Oak Casino Resort. Premium & deluxe sites. Casino amenities include 1300 slots, 26 tables, pool, fitness center, live entertainment, restaurants/ bars, gas & conv. store.



LONG TERM STAY



Paradise Pines RV Park

14360 Skyway | Magalia, CA 95954 (530) 413-8078 | paradisepinesrvpark.business.site





The eastern Sierra Bristlecone Pines are very old at approximately 4,600 years but the Mojave Cresote shrub is the oldest living foliage at approximately 43,000 years-old.



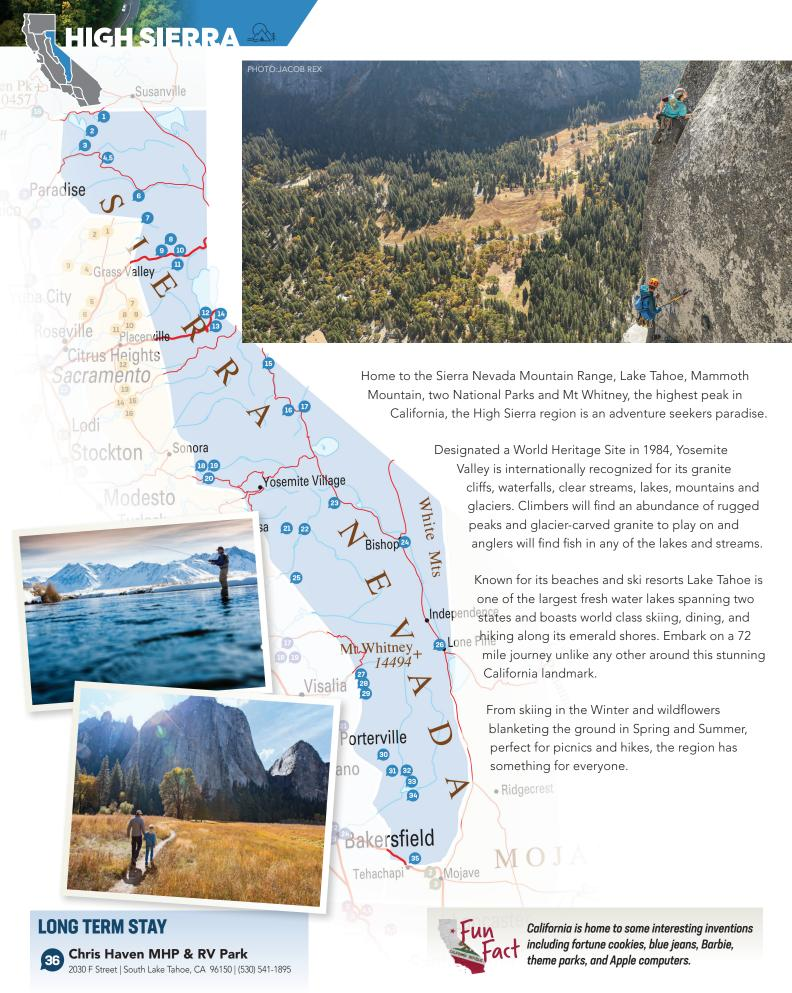


SMOKE-FREE GAMING | TABLE GAMES | 600+ MACHINES



COME CHECK US OUT OR VISIT WWW.CHICKENRANCHCASINO.COM

HWY 108 | Jamestown, CA | 209.984.3000



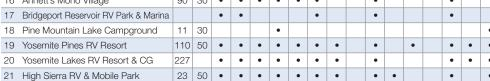


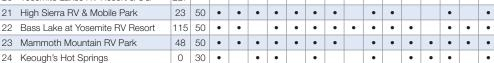
No. PARK NAME 1

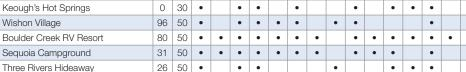
No.	PARK NAME	⁴ UL,	MAY OKES	TENTES	PUL, SWELL	405, 14PL JUNE	RESTA	(411), ONS.	57.04 54.0WED	.s	8/G 8/	WIE FRENC		\$0, 74°, 00	S. K.	FE	PLAN MENDEY	KEND OW
1	North Shore Campground	0	30	•	•	•	•	•	•			•				•	•	
2	Forest Park RV Spaces	49	30		•		•	•	•			•				•		
3	Twain General Store & RV	0	30	•	•		•	•	•							•	•	•
4	River Ranch RV Park	32	50				•	•								•		•
5	Pioneer RV Park	62	50		•		•	•		•	•	•	•			•		•
6	Movin' West RV Park	51	30	•	•	•	•	•				•	•			•		
7	Sierra Skies RV Park	29	30		•	•	•	•				•				•		
8	Webber Lake Campground	0	0	•	•						•					•		
9	Snowflower RV Resort & CG	0	30	•		•	•	•	•	•		•		•		•	•	•

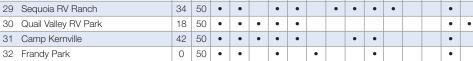
	Sierra Skies RV Park	29	30		•	•	•	•				•			•		
	Webber Lake Campground	0	0	•	•						•				•		
	Snowflower RV Resort & CG	0	30	•		•	•	•	•	•		•		•	•	•	•
Э	Coachland RV Park	131	50		•		•	•		•		•	•		•	•	•
1	Truckee River RV Park	50	50	•		•	•	•	•		•	•			•	•	•
>	Tahoe Valley RV Resort & CG	327	50	•		•	•	•	•	•		•	•	•	•	•	•

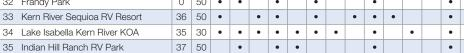
10	Coachland RV Park	131	50		•		•	•		•		•	•			•	•	•
11	Truckee River RV Park	50	50	•		•	•	•	•		•	•				•	•	•
12	Tahoe Valley RV Resort & CG	327	50	•		•	•	•	•	•		•	•	•		•	•	•
13	Hope Valley Resort	19	30	•		•	•		•							•		
14	Silver City RV Resort	202	50	•	•		•	•	•	•	•		•	•	•	•	•	•
15	Coleville/Walker KOA	43	50	•	•	•	•	•	•	•	•	•	•	•		•	•	
16	Annett's Mono Village	90	30	•	•	•	•	•	•			•				•		















CHESTER

25

26

27

28

North Shore Campground

541 Catfish Beach Rd | Chester, CA 96020

(530) 258-3376 | northshorecampground.com info@northshorecampground.com

2 mi E of Chester on Hwy 36. On Lake Almanor. Big trees, spectacular views. Boat docks, fishing. Kayak/paddleboards. Lake view/lake front sites, cabin. Security gate. Free WiFi. Wk/Mo/Seasonal rates. Close to Lassen Nat'l Park. Open mid Apr-Oct, snow permitting.



2

3

CANYON DAM



Forest Park RV Spaces

29689 Hwy 89 | Canyon Dam, CA 95923

(530) 284-7405 | campingfriend.com/forestparkrvspaces forestpark@charter.net

Reno: 395 to SR 70 to SR 89 to Canyon Dam. Sacramento: I-5 to Chico to SR 70 to SR 89 to Canyon Dam. 1/3 mi to Lk Almanor backing Plumas Nat'l Forest. Lrg sites. Showers, laundry. Store, boat ramp, bike/hike/golf, dine nearby. Pets welcome. Open May-Oct.





Twain Store & RV Park

130 Twain Store Rd | Twain, CA 95984 (530) 283-2130 | twainresort@gmail.com

Off Hwy 70, 17 mi west of Quincy. Small, quiet, family friendly park in the beautiful Feather River Canyon! RV/tent sites all w/water & electric. Onsite restaurant/deli w/house made treats. Walk to river access. Discovery pt #21 on the Plumas Nat'l Forest Backcountry Discovery Trail.

QUINCY



River Ranch RV Park

42331 Hwy 70 | Quincy, CA 95971

•

•

•

•

(530) 283-1908 | riverranchrvpark.com | daynelewis7@gmail.com Shady spaces nestled on the banks of Spanish Creek. Near downtown Quincy and Feather River College. Enjoy quiet evenings, swimming, hiking, and all of what the Northern Sierras have to offer!

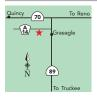


Pioneer RV Park

1326 Pioneer Rd | Quincy, CA 95971

(530) 283-0769 | pioneerrvpark.com | info@pioneerrvpark.com N on Fairgrounds Rd off Hwy 70. R on Pioneer Rd. Btwn Lassen Nat'l Park & Reno/Lake Tahoe. Lrg, level, paved pull thrus. Restrooms, laundry, clubroom. Quiet, shady. Free Wi-Fi, TV. Near golf, lakes, rivers, Feather River Cnyn. Day/Wk/Mo/Club rates. Next to frisbee golf, pickleball, and tennis court. Open all year.

GRAEAGLE



Movin' West RV Park

305 Johnsonville Rd | Graeagle, CA 96103

(530) 836-2614 | vacationgraeagle.com | movinwestrv@gmail.com 60 mi NW of Reno, 25 mi E of Quincy. From Hwy 70 & 89: 1 mi S to County Rd A-14, R 1/4 mi, 47 mi N of Truckee. In Plumas Nat'l Forest. Lrg sites, limited tent camping, showers. Group camping, picnic area, horseshoes. Many lakes & streams. Hiking, tennis, golf courses & more. RV storage. Walk to Graeagle. Open 5/1-10/21.



HIGH SIERRA

SIERRA CITY



Sierra Skies RV Park

100 Carrier Circle | Sierra City, CA 96125 (530) 862-1166 sierraskiesrvpark.com

parkmanager@yahoo.com

From I-80: Hwy 49 N to Grass Vly, L on Hwy 49 to Sierra City, R at Hayes St, L to park. From I-395 N: W on Hwy 70 to Hwy 49 S thru Loyalton to Sierra City. L on Hayes to park. On the Yuba River. Fish & hike. Gold panning onsite. Nearby golf, dining, groceries, church, post office. Phone hookups. Free WiFi hotspots. Open 5/1-10/31.

SIERAVILLE



Webber Lake Campground

Sierraville, CA 96126

(530) 587-2267 | tdlandtrust.org/webber-lakelacey-meadows reservations@tdlandtrust.org

Hwy 89, 17 miles N of Truckee, take Jackson Meadows Road W for 8 miles to the sign for Webber Lake. Turn L and proceed down a dirt road for 1/4 mile. Closed gate, road forks to the R, 1/4 mile is a dirt road to the L and sign pointing to TDLT Lacey Meadows parking area. Follow road 0.6 mile to parking area, interpretive kiosks, and maps of area.

EMIGRANT GAP



Snowflower RV Resort

41776 Yuba Gap Dr | Emigrant Gap, CA 95715 (530) 389-9612 RVontheGo.com/California

snowflower@equitylifestyle.com

I-80 E: Yuba Gap Exit, 30 mi E of Colfax. Turn R, stay L at the "Y" Follow signs to park. Four season park - beautiful all year! Many recreational opportunities in the park - fishing, hiking & paddleboats. Visit Donner Lake, Lake Tahoe, Tahoe National Forest.

TRUCKEE



Coachland RV Park

10100 Pioneer Trail | Truckee, CA 96161

(530) 587-3071 | coachlandrvpark.com | coachlandrvpark@yahoo.com From I-80: Hwy 89N, Exit 188, just E of downtown. Entrance ¼ mi N of I-80 at jct Pioneer Trail/Donner Pass Rd. Among pines. Min. from Lake Tahoe. ½ mi to downtown. Surrounded by numerous lakes, streams. Fishing, hiking, mtn. biking. World class skiing nearby. LOW MONTHLY RATES! OPEN ALL YEAR.



Truckee River RV Park

10068 Hirschdale Rd | Truckee, CA 96161 (530) 448-4650 | truckeeriverry.com | truckeeriverry@gmail.com I-80 to Hirshdale exit. Turn Right on Hirschdale to park entrance. 50 space RV park less than 1 mile from Boca/Stampede Reservoir and across the street from the Truckee River with excellent river fishing and white water rafting.

SOUTH LAKE TAHOE





Tahoe Valley Campground

1175 Melba Dr | South Lake Tahoe, CA 96150 (530) 541-2222 | RVontheGo.com/California

Tahoe_Valley@equitylifestyle.com

Off Hwy. 50 at B St just S of the intersection of Hwy 89. Tahoe's premium resort. All the comforts of home. 85 ac of pines, Irg sites, satellite TV, pool, tennis & more. Some amenities seasonal. OPEN YEAR ROUND!

HOPE VALLEY



Hope Valley Resort

14655 Highway 88 | Hope Valley, CA 96120 (530) 694-2203 | hopevalleyresort.com

info@hopevalleyresort.com

On the W Fork Carson River as it cascades into scenic Woodfords Canyon. Full RV hookups, drive-in & walk-in campsites. Cabins nearby. Hot showers. Complimentary coffee, tea, hot chocolate in the morning! Open May thru Sept.

MINDEN



Silver City RV Resort

3165 Hwy 395 | Minden, NV 89423

(775) 267-9959 | www.silvercityrvresort.com

In the heart of Carson Valley near Reno, Carson City, Lake Tahoe, and Virginia City. 202 RV sites with pull thrus and 35 wide to 55-65 feet long and 50 amp electric. Large convenience store with liquor license and slot machines, pool, spa, playground, clubhouse, free wifi and cable tv. Long term welcome.

COLEVILLE

8

9



Coleville/Walker KOA

110437 US Hwy 395 | Coleville, CA 96107

(530) 495-2255 | meadowcliff.com | stay@meadowcliff.com 6 mi S of Monitor Pass (Hwy 89), 60 mi N of Lee Vining. In Eastern Sierras, between Yosemite/Lake Tahoe/Reno. Lrg FHU sites. Picnic tables, TV, free WiFi. Clubhouse, pool, restaurant & store. Propane. Big rig friendly! Groups welcome! Presidents & Founders Award in 2016. Open 3/10-11/15.

BRIDGEPORT



Annetts Mono Village

PO Box 455 | Bridgeport, CA 93517

(760) 932-7071 | monovillage.com

On Upper Twin Lake. Rugged, scenic 7000' elev, easily reached by paved road. Popular get-away for fishermen & families. Camp/fish/ hike/boat. Cocktail lounge, gift shop, cafe, boathouse, licenses, ice. RV storage, fish enhancement program. Open last Sat. in April-Oct 31





1845 Hwy 182 | Bridgeport, CA 93517 (760) 932-7001 | bridgeportreservoir.com

info@bridgeportreservoir.com

1¼ mi N of Bridgeport on Hwy 182. 1st business on L past airport. Full service. Quiet. Clean. Stunning views, PULL-THRUS, tent sites. Marina, propane, WiFi, Verizon cell srvc. Pets/horses welcome. ATV trails/roads from park to Bodie Hills. Open Apr-Oct.

GROVELAND



12

13

Pine Mountain Lake Campground

13500 Rocky Point Dr | Groveland, CA 95321 (209) 962-8615 | pinemountainlake.com

campground@pinemountainlake.com

Take CA-120 E towards Groveland/Yosemite. L on Ferretti Rd to Rocky Point Dr. L to entrance. Approx 2 mi from Pine Mtn Lake. Access to private lake amenities avail for purchase at main gate. Onsite dump station. Check us out online!



Yosemite Pines RV Resort & Family Lodging

20450 Old Hwy 120 | Groveland, CA 95321 (209) 962-7690 | yosemitepinesrv.com

yosemitepinesrv@yosemitepinesrv.com

Hwy 120: Most direct all season route to Yosemite Nat'l Park. Cabins, pool, petting zoo, gold panning, self-guided gold mine tour, exercise/ bike trail, campfires, storytelling & planned activities. Clubhouse w/full kitchen for groups.





18

17



GROVELAND



Thousand Tsails

RVontheGo.com

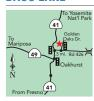
Yosemite Lakes RV Resort

31191 Hardin Flat Rd | Groveland, CA 95321 (209) 962-0109 | RVontheGo.com/California

yosemitelakes@equitylifestyle.com

Hwy 99S to J-7. E to Hwy 120, E 7 mi past Buck Meadows. Hwy 99N to Merced. Hwy J-59 N to La Grange, Hwy 132 E to Coulterville. J-20 13 mi E to Hwy 120, R 13 mi. 5 mi from W gate of Yosemite Nat'l Park. Tuolumne River runs thru this 400 acre preserve.

BASS LAKE



High Sierra RV & MH Park

40389 Hwy 41 | Oakhurst, CA 93644

(559) 683-7662 | highsierrarv.com | camping@highsierrarv.com Hwy 41 N, E on Rd 426, L on Golden Oak Dr. Mtn setting on Fresno River. Near Bass Lake, Yosemite Nat'l Park. Shaded full/ partial hookups, tent sites, restrooms, showers. Dump station, LPG. Clubhouse. Groups/pets welcome. Free WiFi. Near shops/ theater/restaurants.



Bass Lake at Yosemite RV Resort

39744 Road 274 | Bass Lake, CA 93604

(559) 642-3145 | basslakeatyosemite.com

From Fresno Hwy 41 N to Rd 222. Turn right on Rd 222 which becomes Rd 274. Offers a complete family experience - playground, swimming pool, children's theatre, adult, teen and toddler clubhouses, cafe, children and adult activities, nightly bonfire, dances. Lots of local activities too

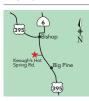
MAMMOTH LAKES



Mammoth Mountain RV Park

2667 Main St | Mammoth Lakes, CA 93546 (760) 934-3822 | mammothrv.com | info@mammothrv.com On Hwy 203, 2.3 mi W of Hwy 395 across from U.S.F.S. Visitor Ctr. Centrally located for hiking, biking, golfing, fishing, hunting, horseback riding. Devil's Post Pile Nat'l Monument, Mono Lake Tufa Rsrv, Bodie Ghost Town nearby. Children's play area, indoor heated pool/spa. Walk to town for shops, restaurants.

BISHOP



Keoughs Hot Springs

800 Keough's Hot Springs Rd | Bishop, CA 93514 (760) 872-4670 | keoughshotsprings.com

keoughs1919@gmail.com

Visit historic Keough's Hot Springs, Est. 1919. Natural hot springs pool & soaking pool. Gift & swim shop, snack bar. Clean grassy sites, electric & water, max amp 30. Hot showers. Rustic tent cabins, trailer rentals. Rock gardens. RV storage.

SHAVER LAKE



LONE PINE



Boulder Creek RV Resort

2550 S Hwy 395 | Lone Pine, CA 93545

(760) 876-4243 | BoulderCreekRVResort.com

bouldercreekrv@gmail.com

Gateway to Eastern Sierras, Mt. Whitney. Between Yosemite-Death Valley. Home of the famous Alabama Hills. Lrg sites, BBQs, picnic tables, beautiful views. Full recreational facilities w/amenities. Cable, WiFi. Cabins. Dog park. RV storage. Golf nearby.

THREE RIVERS



Sequoia Campground & Lodge

40457 Sierra Dr | Three Rivers, CA 93271 (559) 561-4424 | sequoiacampground.com

stay@sequoiacampground.com

Nestled in the foothills at the entrance to Sequoia and Kings Canyon National Park, along the rambling Kaweah River, Sequoia Campground and Lodge is a camper's paradise. Our sprawling, 25-acre riverfront property offers abundant camping, fishing, and swimming, set amongst a grove of beautiful Sycamore trees.



Three Rivers Hideaway

43365 Sierra Dr (Hwy 198) | Three Rivers, CA 93271 (559) 561-4413 | threerivershideaway.com

info@threerivershideaway.com

Hwy 99 take Hwy 198E 37 mi through Three Rivers. Go 1/4 mi E of Sierra Lodge on L. 3½ mi E of Sequoia Nat'l Park. 5 mi W of Lake Kaweah. Located on the Kaweah River. Quiet shaded park. Hike, boat, raft, bike, golf, fish, swim. Pet friendly. WiFi.



Sequoia RV Ranch

43490 North Fork Dr | Three Rivers, CA 93271 (559) 561-4333 | SequoiaRVRanch.com

sequoiarvranch@gmail.com

Hwy 99, take 198E for 36 mi, L on N Fork Dr, 2.2 mi, park on R. 8 mi to S entrance to Seguoia Nat'l Park. Min from Lake Kaweah. 21 acres, riverfront sites along N. Fork of Kaweah River. Fishing, swimming, rafting, dog park. Firepits, picnic tables. Pets ok. Open all year.

HOT SPRINGS



Quail Valley RV Park

40587 Hot Springs Rd | California Hot Springs, CA 93207 (661) 548-6299 | quailvalleyrv.com | quailvalleyrv@hotmail.com From Bakersfield, Hwy 65 N 30 mi to Ducor. R on Ave 56, 26 mi to Quail Valley. 1 mi from Sequoia Nat'l Park. In heart of deer, quail, turkey, squirrel hunting area. Equestrain trails, stalls available. Historical Indian sites. Grassy sites, stream, picnic tables, BBQs, playground, showers, restrooms, RV storage.

KERNVILLE



Camp Kernville

24 Sirretta St | Kernville, CA 93238 (760) 376-2345 | campkernville.com

campkernvillereservations@gmail.com

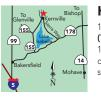
From Bakersfield: Hwy 178E to Isabella/155 off ramp. Go L approx 15 mi to Kernville, L on Sirretta St. On the Kern River in the historic town of Kernville. Stroll shops, cafes or relax along riverbanks. Fishing, white water rafting. Min to lake for boating, skiing. Open year round.



Frandy Park

11252 Kernville Rd | Kernville, CA 93238

(760) 376-6483 | frandy.net | camping@frandy.net In Kernville, make 1st R after bridge into park. In downtown Kernville. 2 rafting companies onsite. 10 min drive to lake. River access. Limited campsites available on river bank. Dump station. Groups & Pets welcome. Four covered wagons and one teepee available for overnight stays. Open year round.



Kern River Sequoia RV Resort

13801 Sierra Way | Kernville, CA 93238

(760) 376-6119 | KRSRVResort.com | info@KRSRVResort.com 1/4 mi NE of Kernville on Sierra Way. Riverfront campground. Gated, clean, quiet family campground. Pets & groups welcome. Walk to store, laundry, restaurants, & shopping.











31



HIGH SIERRA

WELDON



Lake Isabella/Kern River KOA

15627 Hwy 178 | Weldon, CA 93283



www.lakeisabellakoa.com | lakeisabellakoa@gmail.com On Hwy 178 11 mi E of Lake Isabella, 32 mi W of Hwy 14. Perfect for outdoor enthusiasts. In Sierra near Kern River Preserve. Kayak, whitewater raft. Lake nearby: boat, jet ski, fish, windsurf, swim. Access to OHV trails. Shady pull-thrus, tent sites, pool, store, pub. Ice cream socials, crafts, games, movie night. Free WiFi.

TEHACHAPI



Indian Hill Ranch & RV Park

18061 Arosa Rd | Tehachapi, CA 93561 (661) 822-6613 | indianhillranch.com



900 acre working ranch. Scenic, ancient oaks, wildlife, 5500' elev, 8 mi of hike/bike trails. Gated 40 acres w/2 lakes, FHU, restrooms/ showers, seasonal area for groups/events. Laundry, propane. Docile pets. WiFi-extra.

FIREWOOD Buy It Where You Burn IT!

Tree-killing insects and diseases lurking in firewood can devastate native forests and valuable landscaping trees. These insects and diseases can't move far on their own, but when you transport firewood you transport the insects as well. An infestation can start simply by setting your wood down next to your firepit. The nonnative pests leave their host transport wood for a forest of new timber.

New infestations can destroy our forests, lessen property values, and cost huge sums of money to control. Some of the pests and diseases carried by firewood include: Invasive Shot-Hole Borers, Goldspotted Oak Borer, Redbay Ambrosia Beetle, Gypsy Moth, Emerald Ash Borer, Asian Longhorned Beetle, and Diseases such as Sudden Oak Death (see http://firewood.ca.gov/index2/

Our native trees have evolved to survive with local insects, and diseases and the native predators eat native insects which keeps their numbers in check. Nonnative insects and diseases have few (if any) predators, and the native trees have few (if any) natural defenses against them. Tiny insect eggs and microscopic fungal spores are not visible to the naked eye and can elude experts, but these tiny threats are enough to destroy an entire ecosystem.

Never assume wood that "looks safe" is safe to move. The California Firewood Task Force recommends using only wood that has been collected within the region and to buy it locally to where you plan to burn it. A good rule of thumb is "The shorter the distance you move firewood, the better." When transporting firewood from outside California, it is subject to inspection at border stations and may be confiscated if pests are observed.

Additional information can be found at: Firewood Task Force Don't Move Firewood CDFA Border Patrol Pest Prevention Q&A



CONTINUED FROM PAGE 15

Bodie is "a town frozen in time." During the gold rush boom in the 1880s, the town of Bodie grew to have a population of around 10,000 people. Bustling with families, miners, and store owners, along with robbers, gunfighters, a red-light district,



and travelers from all over the world, Bodie was destined to be ridden with crime. There were as many as 65 saloons in town at one point, and they were always filled with miners after their days spent in the mills. The mixture of money, alcohol, and gold would sometimes be deadly. There are reports that the residents would often ask "Have we a man for breakfast?", which was a polite way of asking if there were any fatal fights the night before. Bodie was more widely known for its lawlessness rather than its riches, and this reputation combined with several fires, Prohibition, and the Great Depression would send Bodie into an irreversible downward spiral. Eventually, the losses from the mines outweighed the gains, and Bodie was finally referred to as a ghost town in 1915. When the Bodie Railway was abandoned and scrapped for iron in 1917, Bodie was almost completely abandoned. There is a story of a little girl whose family was moving from San Francisco to Bodie, and in her diary was written either "Good, by God, I'm going to Bodie" - or -"Goodbye God, I'm going to Bodie", which perfectly captures the dichotomous reputation of Bodie. Today, visitors can explore Bodie Historic State Park and walk down the deserted streets once filled with people, gold, alcohol, and crime. Mono County Tourism (800) 845-7922, www.bodie.com

After a fire broke out in the Chinese community of Walnut Grove, the members of that community decided they needed a town of their own and began working with land-owner George Locke to turn their dreams into the eventual town of Locke. George Locke leased the land to the original settlers, because the California Alien Land Law of 1913 prohibited selling farmlands to Asian immigrants; many Chinese immigrants were facing unfair discrimination in bigger cities, so Locke served as a promising venture for people and families trying to solidify their piece of the American Dream. Locke has gone down in history as the nation's only town completely settled and inhabited by Chinese settlers. Today, Locke's Chinese population is almost nonexistent, due to many of the original settling families branching out to city suburbs as they received higher education and more progressive views about immigrants were adopted. Locke was designated a National Historic Landmark in 1990 so visitors can appreciate the architecture, history, and hard work that the original Chinese settlers put into this riverside town. www.nps.gov/places/locke-historic-district.htm

In the heart of Gold Country, North Bloomfield takes visitors back 150 years in this preserved gold rush town. Originally named Humbug due to a few failed gold mining trips, the population eventually reached almost 2,000 people once hydraulic mining came into play, which utilizes water to wash away mountainsides in search of gold. As gold mining flourished, the town was renamed North Bloomfield, although this new designation would be short lived. Hydraulic mining was causing countless environmental disasters and was eventually made illegal in 1884. This effectively ended all gold mining efforts in North Bloomfield, causing nearly all miners and their families to abandon their town. Many of the original buildings are still standing today, with some preservation improvements made when necessary. Although not totally

abandoned, the small population of less than 10 people are all dedicated to preserving and sharing the history of one of California's lesser known failed gold rush towns. https:// malakoffdigginsstatepark.org/history/northbloomfield/



Although Hearst Castle is not nearly as rustic as some of the other ghost towns in California, it was still abruptly abandoned and would have been forgotten if not for the impressive architecture, art, and history inside its walls. William Randolph Hearst began building "La Cuesta Encantada" (The Enchanted Hill) after he inherited \$11 million dollars and the 40,000-acre estate after his mother's passing. Hearst began putting his fortune into fruition, and from 1920 to 1939, the castle was under construction constantly in an attempt to cater to Hearst's high-profile quests like Charlie Chaplin and Winston Churchill. When the Great Depression hit along with millions of dollars in debt, Hearst was forced to cease all construction and sell most of his art collection. Hearst's health was declining, and he left the castle for the last time in May 1947. Luckily, the Hearst Corporation donated Hearst Castle, the gardens, and much of the remaining art to the state of California. Since it was abandoned by its original owner and creator, it has become a major tourist attraction and point of intrigue for many, who are all in awe of the man who built his castle just to abandon it. hearstcastle.org/ (800) 444-4445

When John Sutter arrived on the shore of the American River in 1839 and began establishing Sutter's Fort, the traffic his fort brought in created the need for commercial businesses, and the City of Sacramento was created. Although Sacramento's waterfront was an ideal location for success, it was also prone to severe flooding. After several flooding events nearly destroying the entire city, the worst of which being in winter of 1861, effectively turning the Sacramento Valley into an almost 300-mile long inland sea. As many residents left the city for their own safety, others had an idea - raising the streets, buildings, and entire city above the flood level. Thousands of yards of materials were brought in on wagons, and the project to save Sacramento began. As the raising of the city was completed, the old infrastructure created tunnels and corridors underneath the surface of the bustling city. Today, the history of these hardworking settlers can be seen throughout the Old Sacramento Waterfront, a unique 28-acre National Historic Landmark District and State Historic Park that tells the stories of California's gold rush beginnings. Visitors can experience the California State Railroad Museum (the largest railroad museum in North America with a historical train ride), tour the spooky underground tunnels with the Sacramento History Museum, and take part in "Waterfront Days" on Memorial Day Weekend, featuring Old West theatrics, history reenactments, wagon rides, and more. www.visitsacramento.com/ visit/old-sacramento/ (916) 808-7777

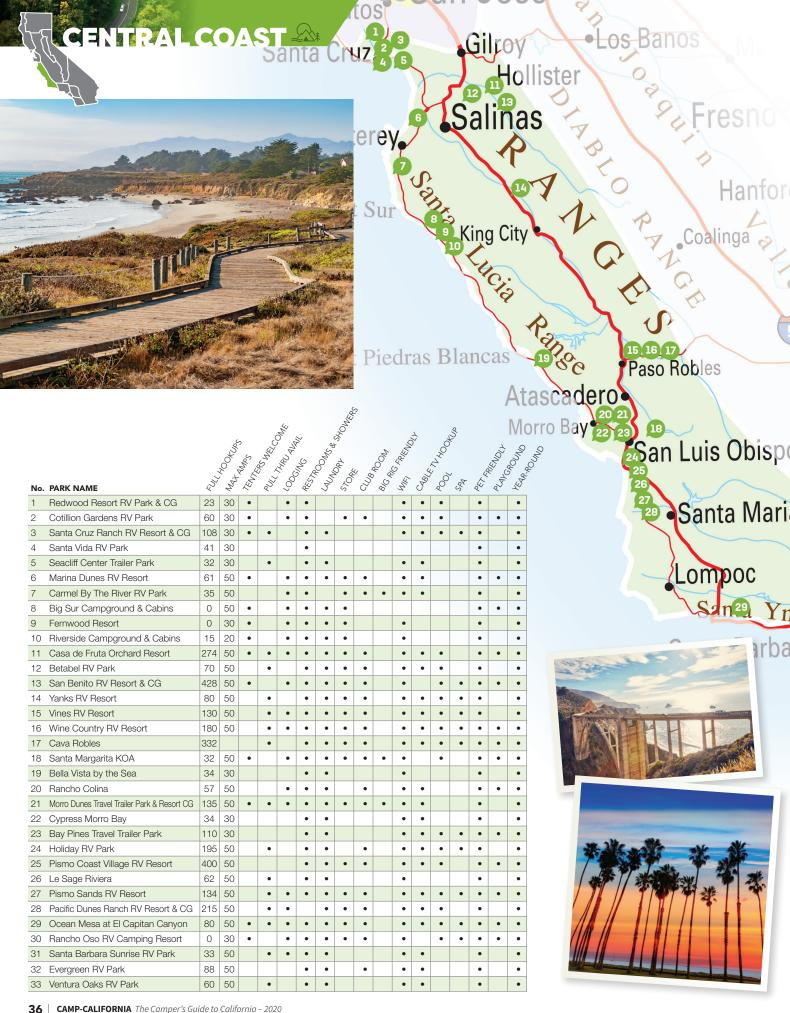


Off the coast of San Francisco sits one of the most interesting abandoned communities in Northern California - Alcatraz Island. Like many mining towns in California, Alcatraz's original purpose was abandoned, and is now a point of fascination for locals and visitors from all over the world. Alcatraz Island was originally meant primarily for a lighthouse, but since has functioned as a military fort, a military prison, and, most famously, Alcatraz Federal Penitentiary. When Alcatraz Island become home to a federal prison in 1934, it was meant to hold the "worst of the worst" - inmates from all over the country who were transferred from other federal prisons for causing problems. Due to its location and the need for maximum security around the clock, Alcatraz was by far the most expensive prison in the country; the expenses coupled with a major escape attempt in 1962 lead to the decision to close the prison in 1963. The infamous inmates combined with attempted escapes, ghost stories, and other rumors surrounding this eerie island has made Alcatraz Island a popular destination for supernatural and historical fans alike. All rumors aside, during its peak, Alcatraz housed an average of 260 inmates along with housing on the island for select staff; inmates and staff also ate all three meals together, every day. Alcatraz sees well over 1 million visitors each year, who can enjoy the chilling stories and rich history of this unique microcommunity through tours of the island and main cellhouse. www.nps.gov/alca/index.htm (415) 561-4900



Once a booming oil drilling town in Los Angeles County, Mentryville is now preserved as a California State Historical Landmark that welcomes visitors to learn about the history of the origin and downfall of this small town. In 1900, the Los Angeles Times said Mentryville was "an ideal community of modest homes", which included a schoolhouse, social hall, bakery, boarding house, a blacksmith shop, a gas-lit tennis court, croquet fields, and more. One thing missing from the town that was common in most other gold rush settlements was a bar; founder Charles Mentry prohibited drinking and foul language in his town to protect his puritanism. When the oil yield began slowing down and the oil industry started changing, almost all the residents of Mentryville left, many tearing the boards and nails from their homes and taking the scraps with them. By 1962, Mentryville was nothing but a ghost town with only a caretaker living in Mentry's former 13-room house, who would eventually be forced to leave after an earthquake destroyed the home in 1994. Today, visitors can see Charles Mentry's grand thirteen-room mansion, the schoolhouse, and a barn still standing, and learn about the history behind the unique, puritanical town of Mentryville. mrca.ca.gov/parks/park-listing/ mentryville/ (661) 259-2701

Most gold rush activity took place in Northern California, although it wasn't unheard of for Southern California to experience some of the action. In early 1870, a cattleman found the first fleck of Southern California gold in a creek, creating San Diego's first and only gold rush. Although Julian was never abandoned, the town's reason for settling soon changed course. As with the rest of the gold rush towns, when the search for gold was eventually a dead end, few pioneers stayed and began farming the rich land. The farmers quickly discovered Julian to be a perfect place to grow apples, and apples are still grown there to this day; Julian is now widely known for their famous apple pies and their annual Julian Apple Days Festival. Visitors can enjoy a wide variety of year-round activities for families and adults, including their historical museums, horse-drawn carriage rides, wine tasting, apple picking, gold mine tours and gold panning, and more. https://visitjulian.com/





The central coast is a dreamland for travelers with its stunning coastline to the west and rugged mountains to the east. Its mild temperatures and beautiful landscapes have attracted many to this area, including famous writers and artists.

Those that appreciate architecture will want to see the remarkable and indulgent beauty of Hearst Castle, one of the most popular non-theme-park attractions in the state. A stop at the Monterey Bay Aguarium is a must do with the Open Sea gallery that is home to schools of fish, stingrays and green sea turtles. Along the notorious HWY 1 you will pass the beach towns of Santa Barbara, Santa Cruz and Big Sur, see jagged sea cliffs, and rolling wine country as you enjoy California's Central Coast.





BOULDER CREEK



Redwood Resort RV Park & CG



Hwy 17: Exit Mt Herman Rd, follow signs to Felton. Go R, R again on Hwy 9. N to Boulder Creek. R on Grove St. Walk to shops/restaurants. Near Big Basin SP, Santa Cruz Boardwalk, Roaring Camp RR. RV Park open all year-CG open May-Sept.

FELTON



SCOTTS VALLEY



Santa Cruz Ranch RV Resort

917 Disc Dr | Scotts Valley, CA 95066

(831) 438-1288 | RVontheGo.com/California

santacruzranch@equitylifestyle.com

Hwy 1, N on 17. Hwy 101, S on 17. Mt Hermon exit. R on Scotts Valley Dr. R on Disc Dr. Shopping-1 mi. San Jose-25 mi. 5 mi to Santa Cruz boardwalk, beach, Roaring Camp Railroad, Mystery Spot, state park. Mature park, trees & grass. Rec room. Ideal climate, no smog.

SANTA CRUZ



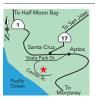
Santa Vida RV Park

1611 Branciforte Dr | Santa Cruz, CA 95065 (831) 425-1945 | santavidarvpark.com

santavidarvpark@gmail.com

Family camping in a beautiful redwood setting. Bubbling creek, nature trails, firepits, picnic tables. Phone & cable avail. for monthly only. Minutes to Boardwalk, wharf, ocean beaches, Mystery Spot & other attractions. Competition golf courses, wineries.

APTOS



Seacliff Center Trailer Park

234 State Park Dr | Aptos, CA 95003

(831) 688-3813 | seacliffrvpark.com | seacliffrv@comcast.net 7 mi S of Santa Cruz. Take State Park Dr. exit off Hwy 1 toward beach. L at Center St. (1st cross street), go 1 blk, L to park. Just a short stroll from Seacliff State Beach, surfing. Conveniently located near fine restaurants & major shopping. Rest & relax in a smog-free atmosphere.

MARINA



Marina Dunes RV Park

3330 Dunes Dr | Marina, CA 93933

(831) 384-6914 | marinadunesrv.com | info@marinadunesrv.com 8 mi N of Monterey. Exit Hwy 1 at Reservation Rd. W ½ blk to Dunes Dr. Gateway to Monterey. Walk path to beach, stroll along the surf, enjoy abundant sealife. Landscaped private sites. Min. to all area attractions and cottages and Glamping tents for rent for two night min.

CARMEL



Carmel By The River RV Park

27680 Schulte Rd | Carmel, CA 93923

(831) 624-9329 | carmelrv.com | carmelrv@gmail.com N or S on Hwy 1, take Carmel Valley Exit 4½ mi, R on Schulte Rd. Park is 1 mi to end, stay R & drive down slight hill to office. Secluded &quiet. Large sites, nestled against the mountains that roll to the river bed. Nearby: Monterey Bay Aquarium, Pebble Beach golf, 17-Mile Drive, Carmel Beach.

CENTRAL COAST

BIG SUR



Big Sur Campground and Cabins

8

47000 Highway 1 | Big Sur, CA 93920 (831) 667-2322 | bigsurcamp.com | info@bigsurcamp.com 24 miles South of Carmel on West side of Hwy 1. AAA approved -

reservations accepted - open all year. Quiet, family friendly camping on the Big Sur River, among the redwoods. RV and tent sites, hot showers, laundry, telephone, playground, basketball, inner tubes. Beach and trail access 10 minute drive.



Fernwood Resort



47200 Highway 1 | Big Sur, CA 93920 (831) 667-2422 | fernwoodbigsur.com

info@fernwoodbigsur.com

Hwy 1, 26 mi S of Carmel, ½ mi N of State Park. In the heart of Big Sur. Along the Big Sur River under a towering redwood grove. Hike to ocean views. Coast access nearby. Cabins, motel, tent cabins on river. Store, espresso, grill, tavern, live music, WiFi. 15 sites w/water/electric.



Riverside Campground & Cabins



47020 Hwy 1 | Big Sur, CA 93920

26 mi S of Carmel. Quiet camping on Big Sur River in Redwoods. RV

Hiking, beach access nearby. AAA approved.

(831) 667-2414 | riversidecampground.com

10

reservations@riversidecampground.com

sites w/elec, water. Cabins & rooms. Clean restrooms, showers, laundry.

HOLISTER



SAN JUAN BAUTISTA



Betabel RV Park

11

9664 Betabel Rd | San Juan Bautista, CA 95045 (831) 623-2202 | betabel.com | manager@betabel.com Driving N on Hwy 101 take Betabel Y Rd exit. Driving S on Hwy 101 take Betabel Rd Exit 349. 18 beautifully landscaped acres with larger than average sites, with lots of grass to play on. New enclosed offleash dog park on-site. All in a quiet rural setting. A short drive to

PAICINES



San Benito RV & Camping Resort



16225 Cienega Rd | Paicines, CA 95043

(831) 389-4477 | RVontheGo.com/California

sanbenito@equitylifestyle.com

Hwy 101 to Hwy 156, past San Juan Bautista. R on Union Rd (1st light) to 4-way stop, R on Hwy 25 S, 10 mi past Paicines, R on Cienega Rd. Immediate L, 4 mi to park. Near Pinnacles Nat'l Monument. Modern facilities. Pool, spa, basketball, family & adult centers.

GREENFIELD



Yanks RV Resort



40399 Livingston Rd | Greenfield, CA 93927 (855) 926-5778 | yanksrvresort.com | info@yanksrvresort.com From Hwy. 101: Exit 295 East side of Hwy. 101 to Livingston Rd (Yanks Way) to park entrance. California's newest RV Resort! Convenient to Central California attractions. Full hookups, pull-thrus, concrete pads & patios, paved streets. Store, clubhouse, pool & spa, fitness center, picnic area onsite. Fenced pet area with pet wash.

PASO ROBLES



Vines RV Resort



88 Wellsona Rd | Paso Robles, CA 93446 (805) 467-2100 | vinesrvresort.com | vines@suncommunities.com East of Hwy 101 on Wellsona Rd. Luxury RV Resort in the Wine Country. Pet friendly RV sites and Vacation Rentals. Wine/beer lounge, pool

table, ballrooms, two pools, spa, fitness cntr. Short drive to Hearst Castle, and coastal beaches.



Wine Country RV Resort



2500 Airport Rd | Paso Robles, CA 93446 (805) 238-4560 | winecountryrvresort.com

winecountry@suncommunities.com

Central Coast's most beautiful resort in the "Wine Country." 23 Cottages. Hearst Castle, beaches, lakes, golf nearby. Club sites & facilities. Waterpark & winery walking distance. Free WiFi. Pets welcome.



Cava Robles



3800 Golden Hill Rd | Paso Robles, CA 93446 (844) 641-5093 | cavaroblesrvresort.com

cavarobles@suncommunities.com

Hwy 101 to exit 231. East on CA-46 for 3 mi. N on Golden Hill Rd for 1/2 mile. Nestled in the Paso Robles wine region, near the Pacific coast. Enjoy pools, spas, firepits, a wellness center, dog parks, and activities from wine tasting to outdoor movies.

SANTA MARGARITA



Santa Margarita KOA



4765 Santa Margarita Lake Rd | Santa Margarita, CA 93453 (805) 438-5618 smkoa.com

reservations@CentralCoastCamping.com

US 101 to Santa Margarita Exit 211. Go 1.7 mi. R on Estrada Ave. (becomes W Pozo Rd).10 mi from US 101. Avoid Hwy 58 W from I-5. "Best Kept Secret on the Central Coast." Rustic & rural. Dirt roads/ sites, steep steps to restrooms. Peace, quiet, starry nights.

CAYUCOS





bellavistamhp@thomsenproperties.net

Off Hwy 1 at Cayucos exit on North Ocean Ave. On California's pristine Central Coast N of Morro Bay. Many fun, seasonal activites, including festivals, surfing, dining, antiquing. North end of town, close to shops, dining. Great ocean views. Temperate all year.

MORRO BAY



Rancho Colina

View the famous Morro Rock

and hear the surf from your site!



1045 Atascadero Rd | Morro Bay, CA 93442 (805) 772-8420

1 mile East of Morro Bay on Hwy 41 (Atascadero Rd) on the North side

of the road. Relax near scenic Morro Bay. Less fog, quiet rural setting, yet only 1½ mi to the beach. Large meeting room with kitchen for groups. Wi-Fi available. Open all year.



Morro Dunes RV Park



1700 Embarcadero | Morro Bay, CA 93442

(805) 772-2722 | morrodunes.com | morrodunes@sbcglobal.net At Hwy 1 & 41, go W, past Motel 6 to beach. Modern restrooms, hot showers, fire pits & tables. Free WiFi. Near: Deep sea fishing, Hearst Castle, Montana de Oro State Park, Museum of Natural History, Bird Sanctuary.



MORRO BAY



Cypress Morro Bay RV & MH Park

1121 Main St | Morro Bay, CA 93442 (805) 772-2515



Driving N on Hwy 1, take Main St offramp, follow Main St. S into town. Driving S, stay on Hwy 1 past Hwy 41 intersection. Take Main St S into town. Closest park to bay (2 blks). Dining, shopping, boating & fishing within walking distance. Reasonable rates, hot showers, clean restrooms, complimentary Wi-Fi. No campfires. WIR SPRECHEN DEUTSCH.



Bay Pines Travel Trailer Park

1501 Quintana Rd | Morro Bay, CA 93442 (805) 772-3223 | baypinesrv.net | baypinesrv@sbcglobal.net From Hwy 1, 1 mile South of Morro Bay, take Los Osos/Baywood State Park Exit # 277. Satellite TV, BBQ area, hot showers and restrooms. Near Hearst Castle, museum, golf, fishing, marina & bird sanctuary.

OCEANO



1205 Silver Spur PI I Oceano, CA 93445

Pacific Dunes Ranch RV Resort



(805) 489-7787 | RVontheGo.com/California Hwy 101: Exit Grand W to Halcyon, S to Cienaga (Hwy 1), W to 22nd, S to Silver Spur. Pismo area's most unique resort! Quiet. Borders Oceano Dunes Preserve. Beach nearby. Stable, horse rentals. Group facilities.

PISMO BEACH





100 S Dolliver St | Pismo Beach, CA 93449

(805) 773-1121 | holidayrvpark.org | info@holidayrvpark.org N: Hwy 101, exit Price St, L on Oceanview, L on Dolliver St. S: Hwy 101 take Pismo Beach exit, Dolliver St. thru town. 2 blks from the Ocean. Enjoy 82° Pool, Spa, Cable TV, WiFi. Clubhouse with kitchen & TV. 10% DISCOUNT when you mention this AD! Valid OCTOBER-APRIL Only.

SANTA BARBARA





100 El Capitan Terrace Ln | Santa Barbara, CA 93117 (805) 879-5751 | oceanmesa.com | info@oceanmesa.com Hwy 101: Exit 117, E on El Capitan State Beach Rd. L on Calle Real. Borders Los Padres Nat'l Forest. El Capitan Canyon State Beach nearby. Ocean views, sunsets. Comfort camping, great weather. Beach, ocean adventures. Pool, spa, Wi-Fi, Cable. Pet friendly.



Pismo Coast Village RV Resort

(805) 773-1811 | pismocoastvillage.com | rv@pismocoastvillage.com 101 S: Pismo Beach exit, 3rd stop light on Dolliver St, turn R. 101 N: Price St exit to Ocean View, L to Dolliver. R to park. On the beach. Hot showers and restrooms, bike rentals, playgrounds, arcade, store. RV service, repair, storage, restaurant. Free Wi-Fi.

Thousand Trails

RVontheGo.com

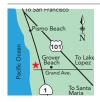
Family Friendly Hospitality

Rancho Oso RV & Camping Resort 3750 Paradise Rd | Santa Barbara, CA 93105

(805) 683-5686 | RVontheGo.com/California ranchooso@equitylifestyle.com

Adjacent to Los Padres Nat'l Forest, Santa Ynez River Rec Area. Beautiful scenery, great for horseback riding, hiking & fishing. Gentle horses for rent. Horse camping, mini-golf, tennis, volleyball.

GROVER BEACH



Le Sage Riviera

319 N Hwy 1 | Grover Beach, CA 93433

(805) 489-5506 | lesageriviera.com | info@lesageriviera.com Le Sage Riviera RV park is located 300 yds from the ocean. Pismo State Golf Course is adjacent. A large variety of activities are available within 1 mile: shopping, dining, golf, hiking, ATV & dune buggy rentals & horseback riding. New bathrooms/showers.



Santa Barbara Sunrise RV Park

516 S. Salinas St | Santa Barbara, CA 93103 (805) 966-9954 | santabarbarary.com | info@santabarbarary.com Hwy 101 N, exit Salinas St (#95). Park is on immediate L. Hwy 101 W, exit Hot Springs Rd (#94B) LEFT LANE EXIT, return to 101 N, exit Salinas St (#95). Park on L. Free strong WiFi, clean hot showers, laundry. All sites full hookups & picnic tables.

Santa Barbara Sunrise: "Most convenient to Santa Barbara proper, Sunrise RV Park is a gem. Very clean. Hands-on managers. Gracious and very accommodating. We'll stay here again when we're in SB!" - Chris from Scottsdale





Pismo Sands RV Resort

2220 Cienaga St | Oceano, CA 93445

(805) 481-3225 | pismosands.com | manager@pismosands.com S: Hwy 101 exit Halcyon Rd. 2¾ mi to Hwy 1. N on Hwy 1: 8/10 mi to park. N: Hwy 101 exit Grand Ave. L ½ mi to Halcyon, L 1¾ mi to Hwy 1, R 8/10 mi to park. Near ocean, Pismo & Shell Beach. Gated. Pull-thru sites. Rental cottages. Showers. Bike rentals, shuffleboard, horseshoes, playground, pool, spa. Free WiFi. We love groups!



The state motto, Eureka! Is a Greek word translated "I have found it!" The motto was adopted in 1849 after the discovery of gold.





A place where slow will set you free. San Luis Obispo County (SLO CAL®) is as California as it gets – from mountain trails to sandy beaches, city culture to casual wine country - all in one easily-traveled area! Here, you'll discover a pace that will allow you to find your natural rhythm and catch up with the things that matter most to you.

SLO CAL is home to multiple wine regions with over 250 wineries and 40 different grape varietals. In addition to wine, craft beer, cider and distilleries pepper the communities and lands of SLO CAL. Designated wine trails and clustered tasting rooms make it easy to plan a winefilled itinerary for a quick afternoon or long weekend of tasting. The uncrowded roads and absolutely stunning scenery enhance the experience, working a playful magic that encourages visitors to relax and delight in their travels.

Slow means taking the time to sip and savor. A vibrant agricultural and wine scene pairs perfectly with SLO CAL Crafted® goods and food - including lavender, olive oils, avocados, cheese and cocktail mixers. Local farms and producers deliver their goods fresh to a dozen year-round farmers markets and to the tables of SLO CAL's incredible restaurants. A wide array of farm stands, retailers and U-pick orchards connect you to the region's agricultural roots and allow you to take these fresh (and downright delicious) foods on the go.


Highway 1 is California's original road trip and this famous byway is ready to feel your wheels in SLO CAL. These views of prime Pacific coastline are prized, loved and highly photographed by locals and visitors alike. From Ragged Point in the north to Nipomo in the south, an overwhelming amount of activities exist. Stop off and gaze at bellowing elephant seals or for a slice of Olallieberry pie. From hiking to art gallery hopping and the majestic Hearst Castle, your Highway 1 itinerary will be full of iconic memories.



Take some time off the road, and explore SLO CAL's natural wonders by foot, horseback or two wheels! Be awed by the grandeur of Morro Rock. Go wild on the Oceano Dunes. Seek serenity on the trails of Montaña de Oro State Park. Get mesmerized by thousands of delicate, fluttering wings at the Monarch butterfly grove. However you choose to reconnect here, do it with what inspires you, with nature and with your loved ones.

Camping in SLO CAL means scenic locations near the mountains, overlooking vineyard valleys or near the Pacific Ocean for sunny days that melt effortlessly into star-studded nights. The RV parks here offer easy access to a wide variety of views, amenities and experiences - from coastal, familyfriendly communities to zip-line adventures, the tastes of wine country and fresh-from-the-seafoodie hot spots. With a variety of options, you can spend the night in a cozy rental cabin, snuggle in your own RV or lie under the stars in your tent. Discover the California less traveled in SLO CAL, San Luis Obispo County!

WELCOME TO THE CALIFORNIA LESS TRAVELED



Holiday RV Park

800.272.3672 - HolidayRVPark.org

Pismo Coast Village RV Resort

888.782.3224 - PismoCoastVillage.com

GROVER BEACH

Le Sage Riviera RV Park

805.489.5506 - LeSageRiviera.com

PASO ROBLES

Cava Robles

866.835.1677 - CavaRoblesResort.com

Wine Country RV Resort

866.550.2117 - WineCountryRVResort.com

Bay Pines Travel Trailer Park

805.772.3223 - BayPinesRV.net

Cypress RV & Mobile Home Park

805.772.2515

Harborview RV Park

805.470.9929 - HarborviewRVPark.com

Morro Dunes RV Park

805.772.2722 - MorroDunes.com

Morro Strand RV Park

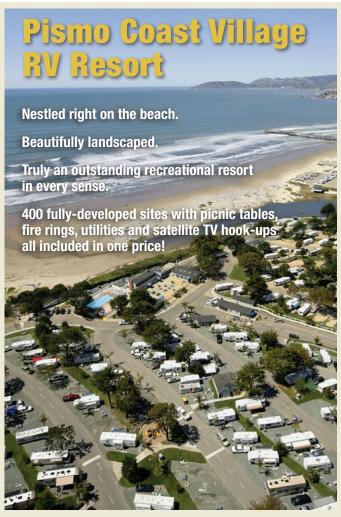
805.772.8232 - MorroStrandRVPark.com

Silver City Resort

805.772.7478 - SilverCityMorroBay.com



SAN LUIS OBISPO COUNTY CALIFORNIA SLOCAL.COM



- Complimentary Wi-Fi throughout the resort
- RV Storage, Parts and Service
- Heated Swimming Pool
- Well-stocked General Store
- Clubhouse
- Bike Rentals
- Mini Golf
- Arcade
- Restaurant

Ask about group and midweek specials!



Reservations: 888-RV-BEACH or 888-782-3224

165 S. Dolliver Street, Pismo Beach, CA 93449

pismocoastvillage.com email: rv@pismocoastvillage.com



OXNARD



Evergreen RV Park



evergreenrvpark@gmail.com Located between Malibu & Santa Barbara. Long term & short term stays. Walking distance to many restaurants, shopping & more. We offer a pet friendly, safe, quiet park with restrooms, hot showers, reading room, laundry facility, firepit, BBQs & fenced dog run.

OAK VIEW



Ventura Oaks

255 Burnham Rd | Oak View, CA 93022 (805) 649-9103 | venturaoaks.com

venturaoaksrvpark@thompsenproperties.net

101 N/S: Exit CA 33N, L on Santa Ana, R on Burnham Rd. Park is on L. In Ventura Co., min to the Ocean! Full hookups, sewer, 30/50 amp. Restrooms, laundry, showers. Easy access to beaches, harbors, hiking, fishing, sightseeing, historic museums. Long term welcome.

LONG TERM STAY



Pismo Dunes

200 S Dolliver St | Pismo Beach, CA 93449 | (805) 773-4807



NEW LAW, NEW PRODUCTS

If you spend any time in a recreational vehicle (RV) or boat, you have likely experienced unpleasant odors from the gray water and black water holding tanks. There are several products available to control these odors. However, they may be more harmful than helpful. Some of the products contain chemicals which adversely impacts the septic systems that receive your holding-tank contents and, as a result, may pollute water resources.

The purpose of these products is to break down waste with the help of microorganisms or good bacteria. Some of the more popular treatment products contain chemicals like Formaldehyde. While effective at reducing holding tank odors, formaldehyde also kills the beneficial bacteria used to digest human waste in septic systems. When too much formaldehyde-laden waste is dumped into septic systems, it can cause the septic systems to fail and potentially contaminate groundwater supplies, potentially closing your favorite campground forever.



WHAT ARE YOU USING?

Check your RV for prohibited products, use bacteria or enzyme-based products only



PRODUCTS ARE PROHIBITED?

Products containing Formaldehyde



WHAT YOU CAN DO!

Use Bacteria or Enzyme based products only



Gold (ountry

Stevens Trail

Difficulty: Moderate

Distance: 9 miles out and back

Gain: 1,735 feet

Listed on the National Register of Historic places this trail features a waterfall and beautiful views of the American River

High Sierra **Mount Tallac Trail**

Difficulty: Hard

Distance: 10.2 miles out and back

Gain: 3.290 feet

Mount Tallac promises unparalleled views from its 9,735 foot summit through forests, along scenic ridgelines, past alpine lakes, and through fields of wildflowers. A bucket list item for sure.

(entral (oast

Salmon Creek Trail to Estrella Camp

Difficulty: Moderate / Hard Distance: 6.5 miles out and back

Gain: 1,300 feet

This hike offers many trail options with waterfalls and pools rewarding those who make it all the way to Estrealla Camp.

LA/0(

Bridge to Nowhere East Fork Trail

Difficulty: Moderate

Distance: 9.3 miles out and back

Gain: 1,276 feet

The highlight of this hike in in the name – a bridge to nowhere built in 1936. Bring a towel and enjoy one of the many swimming holes along this hike.

San Diego

Cedar Creek Falls Trail

Difficulty: Moderate / Hard Distance: 4.9 miles out and back

Gain: 1,033 feet

Hike through back country hills and down the canyon to an amazing waterfall. Permit required on this hike so plan ahead.

Inland Empire

Castle Rock Trail

Difficulty: Moderate

Distance: 2.6 miles out and back

Gain: 833 feet

Beautiful views of Big Bear Lake and surrounding boulders, trees, and a seasonal waterfall can be found on this family friendly hike.

Deserts

Palm Canyon

Difficulty: Moderate

Distance: 2 miles out and back

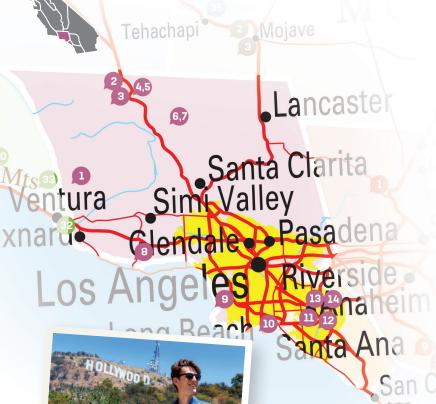
Gain: 295 feet

Experience the largest palm tree oasis in North America along this hike in the desert.



LOS ANGELES | ORANGE COUNTY A

ceansid





Welcome to California's liveliest city! When someone says Los Angeles, you can't help but think Hollywood, movie stars and TV personalities. See a taping of your favorite show at Warner Bros. Studio or have fun seeing how movie magic is made at Universal Studios.

With year-round warm weather, beach towns, gorgeous sunsets and palm trees galore, Orange County has a magical, forever summer vibe that is irresistible. Go surfing in Huntington Beach, see Mickey at Disneyland or California Adventure, visit a museum, shop antiques and window shop in Old Towne Orange. No matter what you choose to do you're sure to have fun in a city with megastar wattage.



	- 4	^ 3	
J. F.	**	1 1 2	3
		1 2 9	-

LONG TERM STAY

Stone Villa RV Park 333 West Bay | Costa Mesa, CA 92627 (805) 709-3855 | StoneVillaRV.com

				TENTE STANDS	AS WEL	1 HAU 4	PESTO WG	ONS	, ∳ ′		BIGAL ON	SFRE	CAB/C	250		,	PLAY WENDLY	, OS
No.	PARK NAME		NA	TENTE		, Jan. 1907	PESZ S	\$ \$\\\\\\\\\\\\\\\\\\\\\\\\\\\\\\\\\\\				N N	2/8/6/	, °O	, St	4	27	?
1	Ventura Ranch KOA	14	50	•	•	•	•	•	•	•		•	•	•		•	•	•
2	Lake of The Woods Mobile Village	27	30					•	•							•		•
3	Pyramid Lake RV Resort	50	50	•	•	•	•	•	•	•		•	•	•	•	•	•	•
4	Castaic Lake RV Park	103	50		•	•	•	•	•			•	•	•	•	•	•	•
5	Valencia Travel Village	303	50		•		•	•	•	•		•	•	•	•	•	•	•
6	Californian RV Resort	100	50		•		•	•		•		•		•	•	•		•
7	Soledad Canyon RV Resort & CG	477	50		•	•	•	•	•	•		•		•	•	•	•	•
8	Malibu Beach RV Park	95	50	•		•	•	•	•	•		•	•					•
9	Dockweiler Beach RV Park	118	50				•	•								•		
10	Golden Shore RV Resort	80	50				•	•	•	•		•	•	•	•	•		•
11	Canyon RV Park	140	50			•	•	•		•				•		•	•	•
12	Orangeland RV Park	195	50		•	•	•	•	•	•		•	•	•	•	•	•	•
13	Newport Dunes Waterfront RV Resort	382	50	•		•	•	•	•	•		•	•	•	•	•	•	•
14	Waterfront RV Park						•	•	•			•	•	•	•		•	•



SANTA PAULA



Ventura Ranch KOA

7400 Pine Grove Rd | Santa Paula, CA 93060 (805) 933-3200 | VenturaRanchKOA.com

Information@VenturaRanchKOA.com

From Hwy 126: 10th St/Hwy 150 exit. Approx 5 mi N. Stay in R lane, towards Ojai. R on Mupu Rd, R on Pine Grove Rd. Lrg pull-thrus w/ patios, safari tents, teepees & deluxe cabins available. Pool, jumping pillow, climbing wall, zip lines, gem mining, hiking trails. Open all year.

PLAYA DEL REY



Dockweiler Beach RV Park

12001 Vista Del Mar | Playa Del Rey, CA 90293 (310) 322-4951 | reservations.lacounty.gov reservations_RVPark@bh.lacounty.gov

FHU, level, paved sites. Table/bbg at site. Surf fishing. Fire rings on beach, v-ball, 22 mi coastal bikepath. SoCal amenities, hang gliding nearby. Open Feb-Dec. More info - reservations.lacounty.gov

FRAZIER PARK



Lake of the Woods Mobile Village

6132 Frazier Park Mountain Rd | Frazier Park, CA 93225 (661) 245-3521

Frazier Park Exit off I-5, 6 miles West, turn left at Midway market into park. Clean air, 5100 ft. elevation, good access, pay phone. Monthly rates. Cable for monthly guests. Mobilehome spaces.

LONG BEACH



Golden Shore RV Resort 101 Golden Shore | Long Beach, CA 90802

(562) 435-4646 goldenshorerv.com gsrvresort@goldenshorerv.com

710 Fwy S, exit at Golden Shore. Go R (S) to resort. Walk to Convention Ctr, Catalina Landing, Aquarium, shopping. Near Queen Mary/beach, 30 min to Disneyland, Univ. Studios, Getty Museum. Group disc. Free shuttle to Long Beach attractions. Resv. recommended.

GORMAN



Pyramid Lake RV Resort

45100 Copco Ave | Gorman, CA 93243 (661) 248-0100 | pyramidlakerv.com

info@pyramidlakerv.com

From I-5: Exit Smokey Bear Rd, E to Copco Ave, L (N), follow to end of road. (about 1 mile). 30/50 amp service. Full hookups includes cable TV, pull thru & back-in sites can accommodate up to 45 ft. Clubhouse. Outdoor pool & spa. Miniature golf.

ANAHEIM

3



Canyon RV Park

24001 Santa Ana Canyon Rd | Anaheim, CA 92808 (714) 637-0210 | canyonrvpark.com

camping@canyonrvpark.com

Exit Gypsum Canyon Rd from 91 Fwy. Entrance on North side of Fwy. Groups, rallies, clubs encouraged. Family fun, playground, bike path. Ice, snacks, firewood. Hay rides, fire rings. Natural wilderness, acres of trees, Santa Ana River, Hot showers, Cabin Rentals,

CASTAIC



Castaic Lake RV Park

31540 Ridge Route Rd | Castaic, CA 91384 (661) 257-3340 | CastaicLakeRVPark.com

castaicrvprk@earthlink.net

I-5 N: Parker Rd Exit 176A, R 1000 ft. S: Lk Hughes offramp Exit 176, S on The Old Road to Parker Rd, L 1500 ft. 5 min to Six Flags Magic Mtn. Shopping, Camping World nearby. 30 min to Universal Studios, L.A. area attractions. Public trans ½ blk. Clean, quiet, friendly.

ORANGE



Orangeland RV Park

Where moments of delight



1600 W Struck Ave | Orange, CA 92867

(714) 633-0414 | orangeland.com | orangelandrvpark@yahoo.com 5 min to Disneyland. Among orange trees. Quiet & restful. Walk to Angel Stadium, Honda Center. Near Frwys. Lrg, landscaped, pull-thru sites. Heated pool. Shuffleboard, playground. Free WiFi. Shuttle service, on-line passes to Disneyland. Day/Wk/Mo rates.

Valencia Travel Village

27946 Henry Mayo Dr (Hwy 126) | Castaic, CA 91384 (661) 257-3333 | valenciatravelvillage.net

reservations@valenciatravelvillagellc.com

On I-5 Exit Hwy 126, 1 mi W of I-5. Complete resort facilities, mature trees, grass, rural & relaxing. Pool, tennis & basketball court. Closest park to Magic Mountain; 5 minutes from Castaic Lake. RV storage. Friendly, family environment.

ACTON



Californian RV Resort

1535 Sierra Hwy | Acton, CA 93510

(661) 269-0919 | calrv.com | info@calrv.com

Soledad Canyon RV Park

4700 Crown Valley Rd | Acton, CA 93510

soledadcanyon@equitylifestyle.com

restaurant, Wi-Fi.

(661) 269-1740 RVontheGo.com/California

Hwy 14N: off on Santiago Rd, L one block, R 11/2 mi on Sierra Hwy. Hwy 14S: off at Soledad Canyon Rd, Exit 27, R 1/2 block on L. A resort for all seasons located to serve all of Southern California. Best recreational opportunities & shopping, complete resort amenities. Reservations

266 acres hi-desert oasis. Temperate climate, year-round fun. 1 hr

from L.A. Adult Center, ball field, basketball, store, family center,

horseshoes, mini-golf, shuffleboard, spa, pools, tennis, volleyball,

8

5



NEWPORT BEACH



1131 Back Bay Dr | Newport Beach, CA 92660

(949) 729-3863 | newportdunes.com

5 mi S of Hwy 73, ½ blk N of Hwy 1. Jamboree Rd to Back Bay Dr.

Private beach on Newport Bay. Mediterranean style village. 1st class amenities. Privacy fencing. Cottages, cabins. Shopping nearby. Disneyland: 30 min.



MALIBU



Malibu Beach RV Park

25801 Pacific Coast Hwy | Malibu, CA 90265

(310) 456-6052 | maliburv.com | info@maliburv.com

From 101: Exit Malibu Canyon/Las Virgines Rd S towards ocean. R at Pacific Coast Hwy. 2 mi to park. Dolphins, whales may be seen from park. Hike the Santa Monica Mtns, walk on the beach. See: Getty Museum, Universal Studios. Shop, dine, relax in beautiful Malibu. Call for pull-thru availability.

HUNTINGTON BEACH



Waterfront RV Park

21871 Newland St | Huntington Beach, CA 92646 (714) 536-8316 | waterfrontrypark.com

manager@waterfrontry.com

Located directly across from Huntington State Beach. Soak up the sun laying by the pool or relax in the spa. Have fun playing billiards or visiting while hanging out in our clubhouse. Laundry facilities available

















Scan To Book Now!



California's Friendliest RV Park

Highest rated RV Resort in the Disneyland®, Anaheim and Los Angeles Area!

- 195 paved sites
- Park pet facilities
- Clubroom with kitchen
- Mini-golf

- Full hookups
- Laundry facilities
- · Heated pool & spa
- Free wi-fi

- · BBQ/picnic area
- Convenience store
- Tiled restrooms/showers
- · Playground







www.orangeland.com | contact@orangeland.com 1600 W. Struck Ave., Orange, CA 92867

Laid-back Lux in the Heart of Newport Beach

Surrounded by a Nature Preserve, World-Class Dining & Shopping, and all that Orange County offers.





Family Fun w/ Watersports & Inflatable Water Park



Enjoy Live Entertainment & Movies on the Beach



Dine at the Waterfront Back Bay Bistro



RV & Tent Camping • Marina • Boat Launch 1131 Back Bay Dr. • Newport Beach, CA 92660 800-765-7661 • www.NewportDunes.com



Explore Newport Beach on Beach Cruisers



GET COUPONS AT HFTOOLS.COM/CAMPCA

GET YOUR COUPONS AT

HFTOOLS.COM/CAMPCA

OR TEXT TOOLS TO 34648









2000 WATT SUPER QUIET











HONDA'

















OR GO TO HFTOOLS.COM/CAMPCA













Sunshine, perfect weather and plenty of sandy coastline make the San Diego region the perfect place to vacation. Swim or surf in the warm ocean water or bury your toes in the sand and sunbathe on a beach. Check out the wildlife at some well-known animal parks, like Sea World, the San Diego Zoo Safari Park and the Birch Aquarium, the largest oceanographic museum in the USA. For the family, a trip to Legoland is sure to be a hit with the young ones and the young-at-heart!

"The Beach City", San Diego is known for its mild year-round climate, natural deep-water harbor, extensive beaches, long association with the United States Navy, and rich military history. The regions Balboa Park features more than 17 museums, galleries, and performing arts venues. Its hard to find a better family destination. Happiness is calling from San Diego.

		, W.	30 May 30 King	SAMES	WS WELL	100 JAH 00)	• REST.	100MS.E.	JORY SHOWER		, 4004 (GB)	· WIF FRENC	43/2	70, 10, 10, 10, 10, 10, 10, 10, 10, 10, 1	35		PLAY WENDLY	SA CW
	PARK NAME	400	52.	~	Q~	~	€ ₂	3	<i>ا</i> د	G	Ø)	7,	C)	Q	\(\sigma\)	Q~	Q~	70
1	Oceanside RV Park		-00	•							•							
2	Paradise by the Sea Beach RV Resort	91	50		•	•	•	•	•	•		•	•	•	•	•		•
3	Olive Avenue RV Resort	60	50		•		•	•		•		•		•	•	•		•
4	Woods Valley Kampground	5	30	•			•	•	•	•		•		•		•	•	•
5	Lilac Oaks Campground	33	50	•	•	•	•	•	•	•			•	•		•	•	•
6	Champagne Lakes RV Resort	70	50	•			•	•	•			•	•	•		•	•	•
7	Pinezanita RV Park & Campgrounds	160	50	•		•	•	•	•	•		•				•		•
8	Rancho Los Coches RV Park	135	50	•		•	•	•		•	•	•	•	•	•	•		•
9	Santee Lakes Recreation Preserve	300	50	•	•	•	•	•	•	•		•	•	•	•	•	•	•
10	Oakzanita RV Resort & Campground	121	30	•		•	•	•		•		•	•	•		•	•	•
11	Tiny House Block					•	•					•	•					
12	Santa Fe RV Resort	121	50		•		•	•		•	•	•	•	•	•	•		•
13	Campland On The Bay	400	50	•			•	•	•			•	•	•	•	•	•	•
14	Mission Bay RV Resort	259	50				•	•		•		•	•			•		•
15	La Pacifica RV Park	179	50		•		•	•		•		•	•	•	•	•		•
16	Pio Pico RV Resort & CG	233	30	•	•	•	•	•	•	•		•		•	•	•	•	•
17	Skyline Ranch RV Park & CG	18	50	•	•		•	•								•		•
18	San Diego KOA	197	50	•	•	•	•	•	•	•		•	•	•	•	•	•	•
19	Chula Vista RV Resort/Marina	237	50		•		•	•	•	•		•	•	•	•	•		•



OCEANSIDE

Steps from the Beach!



Oceanside RV Resort

1510 S Coast Hwy | Oceanside, CA 92054

(760) 722-4404 | traveloceanside.com | info@oceansidervpark.com Full Hook-up pull-through & back in RV sites with privacy fencing, tent sites or luxurious Glamping Tents. Amenities: Swimming Pool, Hot Tub, General Store, Clubhouse, Pet Park, Billiards, Boogie Board Rentals, Laundry, Showers, Free WiFi & Cable TV.





Paradise by the Sea Beach RV Resort

1537 S Coast Hwy | Oceanside, CA 92054

(760) 439-1376 | paradisebythesea.com

info@paradisebythesearvresort.com

I-5 exit 51C, W to Coast Hwy, N to resort at bottom of hill. Next to sandy beach & playground. European and Asian travelers welcome! Close to LEGOLAND! 30 min N of San Diego. Surfboards & bikes for rent. Full hook-ups, pull-thrus, free WiFi. Top-rated resort in San Diego!

VISTA



Olive Avenue RV Resort

713 Olive Ave | Vista, CA 92083

(760) 295-9243 | OliveAveRVResort.com

Reservations@OliveAveRVResort.com

From I-5: 78E. Melrose Dr, L 11/2 mi. L on Olive Ave. From 78W: Vista VIIg Dr, R. L on W Vista Way, R on Melrose Dr, 11/2 mi. L on Olive Ave. FHU, pull-thrus/back-ins. Restrooms, showers. Laundry. Pool, spa. WiFi, Cable TV. Clubhouse/Rec Room. Pets ok. Day/Wk/Mth rates.

VALLEY CENTER



Woods Valley Kampground

15236 Woods Valley Rd | Valley Center, CA 92082

(760) 749-2905 | woodsvalley.com

woodsvalleykampground@gmail.com

Oak shaded sites. Clean restrooms, showers. Rec hall, playground, children's fishing pond, mini farm. WiFi in clubhouse. Nearby: San Diego Wild Animal Park, Casinos, Bates Nut Farm, Sea World, San Diego Zoo. RV storage. Wk/Mo/Club rates.



Lilac Oaks Campground

30821 Lilac Rd | Valley Center, CA 92082

(760) 749-1179 | lilacoakscampground.com

info@lilacoakscampground.com

Scenic RV Campground with 3 fishing ponds. Shaded sites under Oak trees and by ponds. 30 mins from beach. Rec & Game Rooms, BBQs & fire pits at each site. Pool, showers, restrooms, general store.

ESCONDIDO



Champagne Lakes RV Resort

8310 Nelson Way | Escondido, CA 92026 (760) 749-7572 champagnelakesrvresort.com

info@champagnelakesrvresort.com

I-15 N or S: Exit Old Hwy 395, S to Nelson Way, then immediately L to enter Resort. Newly renovated. Full hookups, concrete pads, big rig friendly. Tent sites w/elec/cable. 3 stocked lakes. Wild Animal Park, San Diego nearby. RV storage. Day/Wk/Mo rates.

JULIAN



Pinezanita Campground & RV Park

4446 Hwy 79 | Julian, CA 92036

(760) 765-0429 | pinezanita.com | info@pinezanita.com 4 mi S of Julian on Hwy 79. 20 mi N of I-8 on Hwy 79. 26 acres, 5000' elev. Small lake, oaks, pines, paved roads. Showers, ice, firewood for camp fires. Fishing. Cottage rentals. Escape & relax in Historical Julian noted for gold, apples, antiques, clean mtn air, stars.

LAKESIDE





Rancho Los Coches RV Park

13468 Hwy 8 Business | Lakeside, CA 92040

(619) 443-2025 | rancholoscochesrv.com | ranchorvpark@yahoo.com Take exit 22 off of I-8(Los Coches Rd). Go North on Los Coches Rd. to Highway 8 Business. Go East on Highway 8 Business 1/4 mile to the Park entrance. 20 mi E of San Diego. Quiet, off freeway location with easy access to everything. Pets OK. Excellent climate. Disc Golf. Fitness Room. Heated pool & spa. Pool Table. WiFi.

SANTEE



Santee Lakes Recreation Preserve

9310 Fanita Parkway | Santee, CA 92071

(619) 596-3141 | santeelakes.com | santeelakes@padre.org 18 mi E of SD. From I-8: Hwy 125N. R on Mission Gorge Rd. L on Carlton Hills, L on Mast, R on Fanita Pkwy. From 52E: L on Mast Blvd, to Fanita Pkwy, turn L. Over 190 ac of stocked lakes & parkland. RV CG & Cabins. Picnic areas, pedal boats, sprayground. Special events. Resv.

DESCANSO

3

5

6



Oakzanita Springs RV Campground

11053 Hwy 79 | Descanso, CA 91916

(619) 445-2835 | RVontheGo.com/California oakzanitasprings@equitylifestyle.com

I-5 S to Hwy 805. S to I-8 E to Hwy 79N. N 3 mi, L towards Julian to stay on Hwy 79, 3 mi to park on L. Basketball, pickleball, volleyball courts, horseshoes, mini-golf, family center, RC track, pool, spa, wading pool. Country store. WiFi. RV storage.

MT. LAGUNA



Tiny House Block

9849 Sunrise Hwy | Mt. Laguna, CA 91948 (619) 339-9951 | tinyhouseblock.com

From San Diego, I-8 E to Sunrise Hwy/Laguna Mtn Rec Area (50 mi). Go N on Sunrise Hwy (L) 11 mi to Mt. Laguna Dr, R to park. Offering RV sites for Tiny Homes, we believe we must unplug and reconnect with what truly matters. The community at Tiny House Block has got your back. Discover for yourself what's possible!

SAN DIEGO



Santa Fe Park RV Resort

5707 Santa Fe St | San Diego, CA 92109 (858) 272-4051 | santafepark.com

sfp@americanassets.com

Located conveniently between Pacific Beach & La Jolla. Local beaches & bays are less than 3 miles away. Only 10 minutes to Sea World, San Diego Zoo & Downtown. For the avid biker, Rose Canyon bike path is located on Santa Fe St.



California is named after the fictional character, Queen Califia from a book written by Garci Rodriquez de Montalvo in about 1500.

SAN DIEGO

SAN DIEGO



Sandy beach on the bay, marina, launch ramp, boat/watersport/bike rentals. Picnic tables, fire rings, skateboard park, playground. Game/ Video arcade. Leash free dog park. RV storage. Live entertainment (summer). Year round rec. activities. Disc tickets for SeaWorld, other ocal attractions. Book online or by phone.





La Pacifica RV Park

1010 W San Ysidro Blvd | San Diego, CA 92173 (619) 428-4411 | lapacificarvpark.com

lapacificarvpark@thomsenproperties.net

I-5 S: Exit Dairy Mart Rd L, L at 1st light, 200 yds to park on L. Gorgeous weather! Perfect for exploring the SoCal coast. Near spectacular beaches. Min to main bus route, trolley, freeway. Shaded, landscaped sites. Long term stays welcome!

JAMUL





Skyline Ranch RV Park & Campground

17120 Skyline Truck Trail | Jamul, CA 91935 (619) 468-0097

Hwy 94 E, L onto Lyons Valley Rd., stay L onto Skyline Truck Trail at the fork in the road. Approx 5 mi to park on L side. Spacious sites located on 42 acres of beautiful hilltop land. Peaceful and quiet community outside of San Diego. Oak trees, pines, hiking trails, campfire rings & picnic areas make the park beautiful & relaxing.

CHULA VISTA



San Diego Metro KOA

111 N 2nd Ave | Chula Vista, CA 91910 (619) 427-3601 | sandiegokoa.com

info@sandiegokoa.com

In Chula Vista, 7 mi from San Diego. Resort style camping. Landscapes, full service facilities. Great family amenities & customer service. 2013 KOA Franchisee of the Year.



Chula Vista RV Resort & Marina

460 Sandpiper Way | Chula Vista, CA 91910 (619) 422-0117 | chulavistarv.com | info@chulavistarv.com Hwy 5 S to H St exit, turn West to the end. R on Sandpiper Way. On San Diego Bay, Pool/Spa, Store/Boutique, gameroom, modern fitness room. 552 slip marina, waterfront restaurant. Landscaped between each site. Min. away from all of San Diego's attractions. Year round

LONG TERM STAY



15

20 Morena Mobile Village

1395 Morena Blvd | San Diego, CA 92110 | (619) 276-5699



Discover campersAPP®

A network of campground mobile apps



This ad is interactive

Scan the code to see how campersAPP can help you find AND book open campsites while traveling.



Invite your favorite parks to join the network.



Family-Friendly Fun









2211 Pacific Beach Dr., San Diego • 800-422-9386 • www.Campland.com



Campland on the Bay now manages us. Enjoy the same relaxing resort plus all the amenities of Campland, just a short walking distance away.

2727 De Anza Rd, San Diego, CA 877-219-6900 www.MissionBayRVResort.com



- 260 Full Hookup RV Sites Beach Boat Launch
- 24-hour Security Restrooms Showers Laundry





Take a nostalgic drive along a stretch of historic Route 66 and see snow covered San Gabriel Mountains or wander through the regions wine country...this area offers year-round opportunities to get out and explore!

Its uncrowded wilderness, sensational alpine scenery, and the tallest peak in the southern half of the state lends itself to an area teeming with outdoor activity just outside the LA basin.

Amp up your adrenaline at the Auto Club speedway and see some of NASCAR's fastest racers compete. For those that enjoy a slower pace, an abundance of opportunities awaits you! Shop at one of California's outlet malls, take in some wine tasting or play a round of golf!

						N.			Ž,				7		\$			
No.	PARK NAME	FULL	May 30 King	TENTE S	PULL SWELCE	O. W. O.	REST.	LALLINONSE.	5, 140, VS	4 NY	BIGA, COM	WIF FREW	CABL.	0, 1/2 × 00	, RS	Party A	TOMENT OF THE POST	(0,5)
1	Bonita Ranch RV Campground	30	50	•	•		•	•		•		•				•		Ī
2	Holloway's Marina & RV Park	99	50				•	•	•							•	•	Ī
3	Lighthouse Trailer Resort & Marina	62	50		•		•		•				•			•	•	
4	Banning Stagecoach KOA	60	50	•	•	•	•	•	•	•		•	•	•		•	•	Ī
5	Silent Valley Club		50	•	•		•	•	•	•	•	•	•	•	•	•	•	Ī
6	Idyllwild Preserve Thousand Trails	33	30	•		•	•	•	•	•		•		•		•	•	T
7	Reflection Lake RV Park	58	50	•	•	•	•	•	•			•		•		•	•	Ī
8	Wilderness Lakes RV Resort & CG	523	30	•		•	•	•	•	•		•		•	•	•	•	Ī
9	Crane Lakeside Park & Resort	70	50				•	•		•		•	•			•		Ī
10	Launch Pointe	200	50			•	•	•	•	•	•	•		•	•	•	•	Ī
11	Pechanga RV Resort	210	50		•	•	•	•	•	•	•	•	•	•	•	•		
12	Temecula/Vail Lake KOA	168	50	•		•	•		•	•		•			•	•	•	T

LYTLE CREEK



Bonita Ranch RV Campground

900 South Fork Rd | Lytle Creek, CA 92358 (909) 887-3643 | BonitaRanchCampground.com 895bonitaranch@gmail.com

I-15 to Sierra Ave. N on Sierra Ave, turns into Lytle Creek Rd. 6 mi to South Fork Rd. Near: San Manuel Amph, Speedway, San Bernardino Airport. 1500' above valley. Shaded sites. BBQ pit. Creek. Club rates. Near Bonita Falls. Day use picnic, family reunions, etc.

BIG BEAR LAKE

1



Holloway's Marina & RV Park

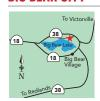
398 Edgemoor Rd | Big Bear Lake, CA 92315 (909) 866-5706 | bigbearboating.com

bigbearboating@hotmail.com

2 hour drive from LA. On the water. Full hook-ups, 50 amp spaces. Full service marina, slips, buoys. Pontoons & jet skis. Tour pirate ship rides. Half court basketball. Play area, tables & ice. Hot showers & restrooms. Open all year.



BIG BEAR CITY



Lighthouse Trailer Resort & Marina

40545 North Shore Ln | Big Bear City, CA 92314 (909) 866-9464 | bigbearlighthouseresort.com lighthousemarina35@gmail.com

2 miles East of Fawnskin off State Hwy 38 - East side of Observatory North Shore of Big Bear Lake. Trailers, campers, tent trailers. Fishing licenses, bait, groceries, souvenirs. Marina: slip rentals. Fishing: rainbow, crappie, blue gill, bass, catfish. Day/Week/Mo/Season. Open

BANNING



Banning Stagecoach KOA

1455 S. San Gorgonio | Banning, CA 92220 (951) 849-7513 | koa.com/camp/banning-stagecoach

banningstagecoach@koa.com

Jct. I-10/Hargrave St Exit 101: Go 1 blk S on Hargrave, R at stop. 2 blks W on Lincoln, go L. Go ½ mi S on San Gorgonio. Near San Jacinto Mtns, perfect for I-10 travelers or a fun family getaway. Nearby: Casinos, golf, water park & world class prime outlet malls.





46305 Poppet Flat Rd | Banning, CA 92220 1(800) 472-5601 | silentvalleyclub.com

svinfo@silentvalleyclub.com

Between San Diego & LA in the San Jacinto Mtns. 850 sites on 450 acres of maintained forestry. Pool, restaurant, lounge, store, 24-hour ranger station. If you have an RV, you need to come to Silent Valley!

IDYLLWILD



Idyllwild Preserve Thousand Trails

24400 Canyon Trail Dr | Idyllwild, CA 92549 (951) 659-4137 | RVontheGo.com/California

idyllwild@equitylifestyle.com

These rugged, pine-covered mountains are perfect for summer hiking, winter snowshoeing. Seasonal catfish pond. Seasonal store. Basketball, horseshoes. Winter day use.

SAN JACINTO





(951) 654-7906 | reflectionlakerv.com | info@reflectionlakerv.com From I-215, E on Hwy 74, 9 mi, turn L on Warren Rd, N 2 mi to park. 'Southern CA's Fishing Campground" Lake front shaded sites on a 17 ac. lake stocked February thru July. Pool, playground, basketball, wall ball courts, horseshoes. Shaded group pavillions, country store.

MENIFEE



Wilderness Lakes RV Resort

30605 Briggs Rd | Menifee, CA 92584 (951) 672-4831 | RVontheGo.com/California

wildernesslakes@equitylifestyle.com Jct I 60/I-215: Take I-215 S to Newport Rd exit, L over frwy. R at 1st light (Antelope Rd) ¾ mi, L on Holland Rd 1.9 mi to Briggs Rd, L ¼ mi to park. 80-acre retreat is fun for all ages. Catch catfish from your site. Mini-golf. Near 5 golf courses.

LAKE ELSINORE

3



Crane Lakeside Park & Resort

15980 Grand Ave | Lake Elsinore, CA 92530 (951) 678-2112 cranelakesiderv.com

resortinfo@cranelakesiderv.com

Terraced/water front sites. Between Lake Elsinore & Ortega Mtns. Natural lake w/all water activities. Beach, boat launch. Year-round recreation. Long term welcome. True Snowbird paradise. Day/Wk/Mo rates-subject to change.

for next-level camping. Hookups, vintage trailers, & yurts. Relax, stay,



& play! Reserve your spot today.

TEMECULA





www.Pechanga.com/rvresort | rvresort@pechanga.com The resort provides an award winning unforgettable experience with access to dining, gaming, relaxing spa, golf. Deluxe, Buddy, Presidential & Chairman sites are available, pet friendly, 24-hr shuttle, groups welcome. Book your experience online today!



Temecula/Vail Lake KOA

38000 Temecula Pkwy | Temecula, CA 92592 (951) 303-0173 | koa.com/campgrounds/temecula

hello@temeculavaillakekoa.com

Formerly known as Butterfield Country. A new dimension in family recreation. Magnificent oak trees fill the property, gourmet market & deli, adobe cellar, horseshoes, picnic grounds, event hall are on site. Haunted hayride, comedy & country nights.

LONG TERM STAY



Samoa Village

310 E Philadelphia St | Ontario, CA 91761 | (909) 984-3910



The state motto, Eureka! Is a Greek word translated "I have found it!" The motto was adopted in 1849 after the discovery of gold.

CONTINUED FROM PAGE 35



Pioneertown is not like other abandoned mining ghost towns in California's desert. This scenic, western town was built in 1946 by and for movie industry professionals. Dick Curtis had a dream of a town that could function as a "living breathing movie set" - a place where those in the movie industry could work and play. With cheap land starting at \$900/acre, Pioneertown soon became a fully functioning town with a well-established community and big plans for expansion, including a 40acre lake, a golf course, an airport, and a shopping mall. As the original investors began shifting their money toward other ventures, land sales plummeted; the lack of safe water available to the town and the fact that western films were losing popularity, Pioneertown's heyday seemed to be finished. Today, Pioneertown welcomes guests to visit to Mane Street (which is accessible by "hoof 'n' foot only" - no cars.) Mane Street is the length of a few city blocks and is home to functioning retail shops, false fronts perfect for photos, and even fake gunfights on some summer weekends. Although it is no longer a hotspot for filming movies, Pioneertown is truly "Where the Old West Lives Again". visitpioneertown.com/

Calico is an Old West mining town located in the beautiful Calico Mountains of the Mojave Desert region of Southern California. In 1881, prospectors discovered silver ore in the dusty mountains near Wall Street Canyon. Soon after, Calico had over 500 mines that reportedly produced more than \$20 million in silver ore over a 12-year span. In its prime, Calico was bustling with prospectors and their families during a time when silver was king. The Calico Mining district became one of the richest in the state and could boast boomtown status, producing not only silver, but over

\$9 million in borax production, and a town with a population of 3,500 that had several saloons, a Chinatown, a schoolhouse and a Red-light district.


According to an article once published in the Los Angeles Times:

Calico was a rip-roaring town teeming with miners, boomers, gamblers and fortune hunters. Thousands of men swarmed up the canyons and gulches from their stone huts each morning to grab with picks and blast with powder the rich silver ore. A dog carried the mail in pouches strapped to his back. The justice of the peace chewed tobacco and swallowed the juice. And the gaudy colors in the minerals stained the mountains which formed a backdrop for it all, reminding someone of a piece of calico fabric. Thus, Calico was named.

When silver lost its value in the mid-1890s, Calico began to lose the majority of its population. Many miners packed up, loaded their mules and moved away, abandoning the town that they once called home. In the blink of an eye, Calico became a ghost of its former self.

This all changed in the 1950s when Walter Knott, the creator of Knott's Berry Farm, purchased the Calico property. Knott had at one time homesteaded in the Mojave Desert and worked in the Calico mines. He purchased the Calico property with the desire to restore the historic town to a semblance of its former physical glory, which ultimately preserved the historic significance of this era for posterity. Mr. Knott architecturally restored many of the buildings to look as they did in the 1880s. In November of 1966, Mr. Knott donated Calico Ghost Town to the County of San Bernardino to continue the operation of the town as a Regional Park. Calico was designated as State Historical Landmark #782. In 2005, the town was proclaimed by, then Governor Arnold Schwarzenegger, to be California's Silver Rush Ghost Town.

Today, Calico is part of the San Bernardino County Regional Parks' system visited by people from around the country and all over the world. In 2018, the Park welcomed over 240,000 visitors. The park offers visitors a glimpse into the past with an



opportunity to share in the town's rich history and enjoy the natural beauty of the surrounding desert landscape. Along with its history, Calico Ghost Town has shops, restaurants, a cemetery, mine and ghost tours, gold panning, a working train, trails overlooking the desert landscape, OHV trails, the Lane House & Museum, and offers camping and outdoor recreation 364 days a year. The park is only closed on Christmas day. Throughout the year, Calico hosts some exciting events including Calico Days celebrating the rich history of the town, Ghost Haunts during the Halloween season, Bluegrass Festival, Civil War reenactments, and a special Holiday Festival complete with performers, carolers and a tree lighting ceremony. Its campgrounds offer 259 sites as well as a mini bunkhouse that sleeps 6 and a large bunkhouse that sleeps up to 20. Both bunkhouses come complete with bunk beds, electrical, heating and air conditioning. Admission into the town is included with all camping. https://cms.sbcounty.gov/parks/Parks/ CalicoGhostTown.aspx 800 862 2542

Come experience a piece of living history!

Silent Valley Club



CELEBRATING 46 YEARS OF MEMORIES





Call Today! We will tell you how to get your FREE Get-away!

** This offer includes rv rental space or campsite plus utilities FREE.

Fees to rent an RV is not included in this offer.

Please contact Silent Valley Club Sales at (951) 849-4501 ext. 238 or sales@silentvalleyclub.com

Attending a short presentation about the benefits of membership at SVC is required

850 campsites nestled into 460 acres of oak and cottonwood forests. Fishing pond, 2 pools (adult & Kids), spa, lounge, restaurant, BBQ area, live music, general store, craft shows, pickleball, hiking and more.

RENTALS ARE AVAILABLE.



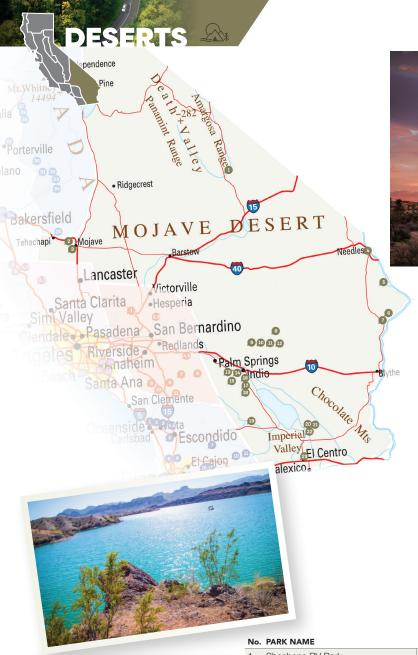




This is a membership park.

It's in a great location, a huge campground, plenty of area for walking, lots of trees and grass, plenty of birds if you like to put out feeders, nice sized spaces with good wifi available. One of our favorite spots when in California. -RJ







Far from the bright lights of the big cities, you will be able to witness some of the most beautiful sunsets and star-filled skies you've ever seen. Campers, RVers, hikers and rock climbers flock to the region to explore places like Death Valley, Joshua Tree National Park and Anza-Borrego Desert State Park.

With wind-swept sand dunes, stunning rock formations, a wealth of animal and plant life, the Desert Region of California will leave you speechless. The region's yearround warm climate is perfect for those who enjoy a round of golf, tennis or sipping drinks poolside at one of the many resort oases that dot the landscape.



		17/1/2	NAT OF	No. The State of t		X, 00,	REST OF	0 ×		y 8	8/C 4/C	'S' 'N	CABLE	, A	/	14		7 X X
No.	PARK NAME	2	7 ₁₂ ,	Æ.	23	0,	A.S.	7	5	2	8/6	, W	F	, O	ST	a di	52	762
1	Shoshone RV Park	31	50	•	•	•	•	•	•	•		•		•		•		•
2	Sierra Trails RV Park	25	50	•	•	•	•	•		•		•	•	•		•		•
3	Spaceport RV Park	48	30		•		•	•				•				•		•
4	Calizona RV Park	94	50		•		•	•		•	•	•				•		•
5	Havasu Landing Campground	180	50			•	•	•	•	•	•	•				•		•
6	Black Meadow Landing	300	50	•	•	•	•	•	•	•		•				•		•
7	Riverland RV Resort	85	50			•	•	•	•	•		•	•			•		•
8	Twenty Nine Palms Resort	172	50	•	•	•	•	•	•	•		•		•	•	•		•
9	Palm Springs Joshua Tree			•		•	•	•	•	•	•	•		•	•	•		•
10	Sands RV & Golf Resort	520	50	•		•				•	•	•		•	•	•		•
11	Catalina Spa & RV Resort	468	50	•	•		•	•	•	•	•	•	•	•	•	•		•
12	Sam's Family Spa Hot Water Resort	170	50	•		•	•	•	•	•		•	•	•	•	•	•	•
13	Cathedral Palms RV Resort	108	50			•	•	•		•	•	•		•	•	•		•
14	Palm Springs Oasis RV Resort & CG	140	50				•	•		•		•	•	•		•		•
15	Palm Springs RV Resort & CG	401	50		•	•	•	•		•		•		•	•	•	•	
16	Shadow Hills RV Resort	100	50	•		•	•	•		•		•	•	•	•	•		•
17	Indian Wells RV Resort	305	50		•	•	•	•		•	•	•	•	•	•	•		•
18	Motorcoach Country Club	50	50		•		•	•			•			•	•	•		•
19	The Springs at Borrego	160	50		•		•			•				•		•	•	•
20	Bashford's Hot Mineral Spa	77	50	•	•		•	•		•		•		•	•	•		
21	Fountain Of Youth Spa RV Resort	800	50	•	•	•	•	•	•	•		•	•	•	•	•		•
22	Del Yermo RV Park	45	50	•	•		•	•				•	•			•		•
23	Rio Bend RV & Golf Resort	500	50		•	•	•	•		•		•	•	•	•	•		•



SHOSHONE



Shoshone RV Park

Hwy 127 | Shoshone, CA 92384 (760) 852-4569 | shoshonevillage.com

villagecentral@shoshonevillage.com Located where Hwy 178 & 127 meet. Gateway to Death Valley. Warm spring pool. Visit nearby Death Valley Museum and the famous Crowbar Cafe & Saloon.

MOJAVE



Sierra Trails RV Park

21282 Hwy 14 | Mojave, CA 93501 (760) 373-4950 | sierratrailsrvpark.com

An oasis stopover on 5 ac. Surrounded by block wall for privacy. 40' pool (summer), Irg community room, lawn, patio, BBQ pits, picnic table. Nearby: Edwards AFB, Red Rock Cnyn, Poppy Reserve. ½ day drive to Death Valley.



Spaceport RV Park

2121 E Nadeau St | Mojave, CA 93501

(661) 824-2811 | spaceportrypark.squarespace.com spaceportrypark@sbcglobal.net

Pull thru sites. Clean, friendly downtown location. A perfect place to stay when trying to avoid the harsh desert weather conditions. Children & pets welcome. Reservations accepted. Open year round.

NEEDLES



Calizona RV & MH Park

1902 Five Mile Rd | Needles, CA 92363 (760) 326-5679 | calizonarypark.com | calizona@citlink.net From I-40 Exit 148 to Five Mile Rd. Scenic desert setting, clean & friendly. Community spirit & activities. Rec House, laundry, free showers, concrete patios, satellite TV, phone available. Trips to casinos, close to fishing & golf. Excellent rates, yearly discounts. Free WiFi for

HAVASU LAKE



Havasu Landing Campground

One Main St | Havasu Lake, CA 92363 (760) 858-4592 | havasulanding.com

campground@havasulanding.com

From I-40 or I-10: take CA US 95 to Havasu Lake Rd. Turn S & go 16.5 mi. R on Main St. A unique destination, no hustle or bustle of the city traffic. Campground & vacation rentals. Tranquil setting, relaxation, nice people & great weather. The perfect hideaway.

PARKER DAM



Black Meadow Landing

156100 Black Meadow Rd | Parker Dam, CA 92267 (800) 742-8278 | blackmeadowlanding.com

info@blackmeadowlanding.com

Needles CA: US 95S to Hwy 62E to River Rd. 12 mi to Parker Dam, take Y to L before Dam, 9 mi to park. Family resort-CA side of Lake Havasu. Year round fun. Watersports. Summer vacation/getaways. Winter outdoor activities. 45 min from London Bridge.

EARP



Riverland RV Resort

3401 Parker Dam Rd | Earp, CA 92242 (760) 663-3733 | riverlandresort.net

reservations@riverlandresort.net

Hwy 62W & Parker Dam Rd. N 5 mi on Parker Dam Rd (R). Riverfront & riverview RV sites for all size rigs. Boat launch, gas dock, fully stocked store. Club room & exercise room. A beautiful getaway location year round. RV & bungalow rentals available. Free WiFi.

29 PALMS



Twenty Nine Palms Resort

4949 Desert Knoll Ave | 29 Palms, CA 92277

(760) 367-3320 | 29Palmsresort.com | info@29palmsresort.com Take Hwy 62 to 29 Palms. Turn N on Adobe Rd. Turn R onto Amboy. Turn L onto Desert Knoll. 8 mi from Joshua Tree Park & 3 mi from Marine base. Many activities during winter season. Snowbirds welcome. Very friendly! Free WiFi. Full work out facility, pool, spa, next to golf course, clean air & more!

DESERT HOT SPRINGS



Palm Springs/Joshua Tree KOA

70405 Dillon Rd | Desert Hot Springs, CA 92241

(760) 251-6555 | koa.com/campgrounds/palm-springs

hello@palmsprings-joshuatreekoa.com

In the subtropical paradise of the Coachella Valley, offering a variety of amenities and activities in a beautifully landscaped resort-style setting. 10 miles from Palm Springs & 45 minutes from Joshua Tree.



The Sands RV & Golf Resort

16400 Bubbling Wells Rd | Desert Hot Springs, CA 92240 (877) 426-5882 | sandsrvresort.com

I-10 exit 123. N on Plam Drive for 3 mi. R on Dillon Rd for 1 mi. Neighboring Joshua Tree Natl Park. Premium RV Sites, 9 hole executive golf course, and planned activities provide opportunities to play without ever leaving the resort.



Catalina Spa RV Resort

18800 Corkill Rd | Desert Hot Springs, CA 92241 (760) 329-4431 | catalinasparvresort.com

reservations@catalinasparvresort.com

I-10 to Gene Autry Dr, RT on Dillon, RT on Corkill. Odorless mineral hot springs, 2 pools, 2 spas, wading pool. 100's of winter activities, live entertainment. Cabins, tent sites, camp store, clubhouse, pickleball, mini golf, fitness center. Near Palm Springs & Joshua Tree National Park.



5

6

Sam's Family Spa Hot Water Resort

70-875 Dillon Rd | Desert Hot Springs, CA 92241 (760) 329-6457 | samsfamilyspa.com

samsfamilyspa@aol.com

4½ mi E of Palm Dr on Dillon Rd. 50 acre Hot Water Resort with a "FAMILIES WELCOME" atmosphere. 4 hot mineral spas, wading pool, lrg. swimming pool. Horseshoes, planned activites (winter season/ holidays). RV storage. "Family owned/operated since 1971".

CATHEDRAL CITY



Cathedral Palms Resort

35901 Cathedral Canyon Dr | Cathedral City, CA 92234 (760) 324-8244 | CathedralPalms.com

cathedral@aarvparks.com

I-10: Date Palm Dr. Exit 126, S to Dinah Shore Dr (31/4 mi) go R. ½ mi to Cathedral Cnyn Dr, go L. On R, approx. 1 mi. Near Palm Springs, casinos, shopping, restaurants. Close to mtns - protected from winds. 50 amp, 1st come-1st served. Res. accepted (not needed Apr-Oct).



Palm Springs Oasis RV Resort

36100 Date Palm Dr | Cathedral City, CA 92234 (760) 328-4813 | RVontheGo.com/California

palmspringsoasis@equitylifestyle.com

I-10 take Date Palm Dr S to Gerald Ford Dr; turn L, park is on corner. Whether you're into golf, tennis, hot air balloon rides, jeep adventures or long walks, Palm Springs is a recreation paradise.

PALM DESERT



Palm Springs RV Resort & Campground

77500 Varner Rd | Palm Desert, CA 92211

(760) 345-1682 | RVontheGO.com/California

palmsprings@equitylifestyle.com

Take I-10 to Washington St exit, L onto Varner Rd go ½ mi to park on R. A perfect winter vacation destination! Golfer's paradise. Basecamp to many natural attractions. Adult/Family Centers, billiards, pickleball, pool and much more!





13

DESERTS

INDIO



Shadow Hills RV Resort

40-655 Jefferson | Indio, CA 92203 (760) 360-4040 | shadowhillsrvresort.com

info@shadowhillsrvresort.com

I-10 E to Indio, take Exit 139 Jefferson. N on Jefferson ¼ mile. Easy access to Palm Springs. 1st class 9,000 s/f clubhouse, fitness center, free Wi-Fi, satellite TV. Pool & spa. Pond. Across from Sun City Shadow Hills Public Golf Course. Trump 29 Casino nearby.



Indian Wells RV Resort

47340 Jefferson St | Indio, CA 92201 (760) 347-0895 indianwellsryresort.com

indianwells@suncommunities.com

Peaceful little resort with mountain views & palm trees. 3 pools/2 spas, billiards, fitness center, and pet park. All sites have full hook-ups, Wi-Fi & cable. With so many activities year round at both the park & in the area, you'll never be bored.



Motorcoach Country Club

80501 Ave 48 | Indio, CA 92201

(760) 863-0789 | motorcoachcountryclub.com

info@motorcoachcountryclub.com

Luxury RV resort w/clubhouse & spa. Lighted tennis courts, 9 hole par 3 golf course, 3 pools w/spas. Fitness center, laundry facilities, waterfront lots. Many planned events. Class "A" Motorhomes 30'-45' only.



Del Yermo RV Park

1500 Spa Rd | Niland, CA 92257

263 E Alamo | Calipatria, CA 92233 (760) 348-7633 | delyermorvpark.com

delyermorvpark@sbcglobal.net

Located in the heart of the best birding, dove hunting, rock hounding and ATV fun in SoCal. Minutes from the Salton Sea, sand dunes, historical mining sites and several wildlife refuges. Free WiFi & Cable TV.



CENTRO

Rio Bend RV & Golf Resort

1589 Drew Rd | El Centro, CA 92243

(760) 352-7061 | riobendrygolfresort.com

riobend@westwindenterprises.com

Hwy 8, 6 miles West of $\dot{\text{El}}$ Centro. Exit Drew Rd, South ½ mile. Golf, driving range, putting green, fishing, pickleball, bocce ball, shuffleboard. Pool, spa, fitness cntr. Poolside entertainment, dining, beer/wine. Free WiFi. Dog run. Planned activities. 5 STAR RESORT.





The Springs at Borrego

2255 Di Giorgio Rd | Borrego Springs, CA 92004 (760) 767-0004 springsatborrego.com

borregono.3@gmail.com

½ mi N of Palm Canyon Dr on Di Giorgio Rd. Approx. ½ mi E of town center. New luxury park, Irg pull-thrus. 9-hole championship length golf course. In the middle of the beautiful Anza-Borrego Desert State Park.





Bashfords Hot Mineral Spa

20 10590 Hot Mineral Spa Rd | Niland, CA 92257 (760) 354-1315 | bashfords.com | mail@bashfords.com 15 mi N of Niland. 3½ mi off Hwy 111 on Hot Mineral Spa Rd. 50 mi S of Indio. Adult park. Full/primitive sites. No resv. Quiet & relaxing. By Chocolate Mtns. Hot mineral water baths, swim & therapy pools, showers. Rec room, bingo, horseshoes, billiards, cards. RV storage. Church srvcs. Clubs call 1st. Open 10/15-5/15.



19


LONG TERM STAY



18555 Roberts Rd | Desert Hot Springs, CA 92241 | (760) 329-7079

Western Village Mobile Home Park

83 Bonanza Rd | Palm Springs, CA 92262 | (760) 473-0686





OCTOBER 2-11, 2020 AUTO CLUB SPEEDWAY



Start your journey at the California RV Show!

Discover nearly every RV make and model at the West Coast's largest consumer sales event! Over one million square feet of RVs at the most competitive prices dealers can offer. Whether you drive off with a new RV or simply dreaming of one, you'll be glad you made the trip!

California RVShow.org



NILAND

16

Fountain of Youth Spa

Relaxing desert oasis. Warm smiles, sunny weather & hot springs

countless activities. Friendly, fun-loving community with 1st class

service. Family owned & operated since 1965. Find out why so many


mineral water melt away the stress. Sparkling 5-star amenities,

(760) 354-1340 | foyspa.com | sales@foyspa.com

campers call "FOY" their home away from home!



CHOST TOWNS




ACROSS

- 2. "Town Frozen in Time"
- 5. Another commodity sought after in the North Coast during the late 1800s.
- 6. Walter Knott of Knott's Berry Farm purchased this town to preserve its history.
- 8. Julian's famous crop.
- 9. The Great_____ lead to many of California's ghost towns.
- 10. Sacramento's old, abandoned streets are now tourable_____

- 11. Old Shasta City's restored visitor center.
- 12. "Where the Old West Lives Again"
- 13. The number of rooms in Charles Mentry's grand mansion.
- 14. Alcatraz Island's original purpose.
- 21. Sacramento's main threat in the mid-1800s.
- 22. The fire that destroyed Old Shasta's elementary school.
- 23. Pioneertown's "Main Street"
- 24. Calico is California's ______Rush Town.

ALLIANCE



CampCalNOW and Camp-California are dedicated to uniting the travel and outdoor hospitality industries, and imploring campers to explore the outdoors.

Camp-California invites our neighboring states to join us on the adventure!

NEVADA MINDEN



OREGON REEDSPORT



Loon Lake Lodge & RV Park

9011 Loon Lake Rd | Reedsport, OR 97467 **(541) 599-2244**

For some of the best camping in the Oregon Coast range, Loon Lake offers affordable RV and tent sites in a scenic location with your favorite amenities.

WASHINGTON PUYALLUP



Bowman Hilton RV Park

15910 Bowman Hilton St E | Puyallup, WA 98372 (253) 779 0399

With fresh forest air, nearby entertainment, and a laid-back atmosphere, we welcome you to Bowman Hilton.

California Welcome Centers

Shasta Cascade

(530) 365-1180 1699 Highway 273 Anderson, CA 96007 info.anderson@visitcwc.com

Gold Country

(530) 887-2111 1103 High Street, Ste. 150 Auburn, CA 95603 info.auburn@visitcwc.com

San Francisco / Bay Area

(800) 404-7673 9 Fourth Street Santa Rosa, CA 95401 info.santarosa@visitcwc.com

High Sierra

(530) 587-8808 10065 Donner Pass Road Truckee, CA 96161 travelinfo@truckee.com

Central Valley

(209) 724-8104 710 W 16th St Merced, CA 95340

Central Coast

(831) 757-8687 1213 N Davis Rd Salinas, CA 93907 info@soulofca.org

Deserts

(760) 253-4782 2796 Tanger Way, Suite 100 info.barstow@visitcwc.com

Orange County

(800) 541-3953 6601 Beach Boulevard Buena Park, CA 90622 welcomecenter@buenapark.com

San Diego

(760) 721-1101 928 North Coast Highway Ste. A Oceanside, CA 92054 visitorinfo@visitoceanside.org



State Mineral: Gold



Capital: Sacramento



State Animal: Grizzly Bear



State Bird:



State Flower: California Poppy



Nickname: Golden State
Motto: EUREKA
250 miles wide and 770 miles long
31st state
39.5 million residents

INDEX



PARK	PG	PARK	PG	PARK	PG	PARK	PG
49er RV Ranch	28	F		Mountain Gate RV Park & Cottages	7	Santa Fe Park RV Resort	49
49er Village RV Resort	27	Fawndale Oaks RV Park	7	Mountain Village RV Park	7	Santa Margarita KOA	38
A		Fernwood Resort	38	Movin' West RV Park	31	Santa Vida RV Park	37
Alameda County Fairgrounds RV Park	12	Flag City RV Resort	17	Mystic Forest RV Park	3	Santee Lakes Recreation Preserve	49
Albion River Campground	4	Forest Park RV Spaces	31	N		Seacliff Center Trailer Park	37
Almond Tree RV Park	19	Fountain of Youth Spa	58	New Horizons Mobile RV Park	20	Sequoia Campground & Lodge	33
Angels Camp RV Resort	27	Frandy Park	33	Newport Dunes Waterfront Resort	45	Sequoia RV Ranch	33
Annetts Mono Village	32	Fridays RV Retreat	7	North Shore Campground	31	Shadow Hills RV Resort	58
Auburn Gold Country RV Park	27	G		Northport MH & RV Park	4	Shasta Lake RV Resort & Campground Shoshone RV Park	7 57
Aurora RV Park & Marina	4	Garden City RV Park	12	Novato RV Park	12	Sierra Skies RV Park	32
B	04	Gold Strike Village Golden Gate Trailer Park	27 12	0		Sierra Trails RV Park	57
Bakersfield River Run RV Park	21	Golden Shore RV Resort	45	Oak Dell RV Park	13	Silent Valley Club, Inc.	53
Bakersfield RV Resort Banning Stagecoach KOA	21 53	Green Acres RV Park	7	Oakzanita Springs RV Campground	49 39	Silver City RV Resort	60
Bashfords Hot Mineral Spa	58	Gualala River Redwood Park	4	Ocean Mesa at El Capitan Canyon Oceanside RV Resort	39 49	Silver City RV Resort	32
Bass Lake at Yosemite RV Resort	33	н		Olema Campground	12	Skyline Ranch RV Park & Campground	50
Bay Pines Travel Trailer Park	39	Hat Creek Resort & RV Park	8	Olive Avenue RV Resort	49	Skyway Villa MH & RV Park	19
Bel Air MH RV Park	21	Havasu Landing Campground	57	Orange Grove RV Park	21	Sleepy Hollow RV Park	4
Bella Vista By The Sea	38	High Sierra RV & MH Park	33	Orangeland RV Park	45	Snowflower RV Resort	32 16
Benbow KOA & Golf	3	Holiday RV Park	39	P		Snug Harbor Resort Soledad Canyon RV Park	45
Betabel RV Park	38	Holloway's Marina & RV Park	52	Pacific Dunes Ranch RV Resort	39	Sounds of the Sea	3
Big Bear Mobile Estates & RV Resort	53	Hope Valley Resort	32	Palm Springs Oasis RV Resort	57	Spaceport RV Park	57
Big Sur Campground and Cabins	38	1		Palm Springs RV Resort & Campground	57	Sportsman's Park LLC	4
Black Meadow Landing Bodega Bay RV Park	57 11	Idyllwild Preserve Thousand Trails	53	Palm Springs/Joshua Tree KOA	57	The Springs at Borrego	58
Bonita Ranch RV Campground	52	Indian Hill Ranch & RV Park	34	Paradise by the Sea Beach RV Resort	49	Stone Villa RV Park	44
Boulder Creek RV Resort	33	Indian Wells RV Resort	58	Paradise Pines RV Park	28	Sugar Barge RV Resort & Marina	17
Bowman Hilton RV Park	60	Inn Town Campground Islander Mobile RV Park	27 21	The Parkway RV Resort & Campground Pechanga RV Resort	19 53	Sun and Fun RV Park	21
Bridgeport Reservoir RV Park & Marina	32		21	Pelican Point RV Park	12	Suncrest Village RV Park	21
Butte Grande Mobile Home Park	21	JGW RV Park	7	Pillar Point RV Park	12	Т	
С		Johnny's Marina & RV Park	3	Pine Mountain Lake Campground	32	Tahoe Valley Campground	32
Cal Expo RV Park	20	,	J	Pinezanita Campground & RV Park	49	Temecula/Vail Lake KOA	53
Californian RV Resort	45	Kamp Klamath RV Park & Campground	3	Pio Pico RV Resort & Campground	50	Three Links Camp	28 33
Calizona RV & MH Park	57	Ken's Trailer Park	13	Pioneer RV Park	31	Three Rivers Hideaway Tiny House Block	33 49
Camp Chiquita Campground	27	Keoughs Hot Springs	33	Pismo Coast Village RV Resort	39	Tradewinds RV Park	12
Camp Letus	33 27	Kern River Sequoia RV Resort	33	Pismo Dunes	42	Travelhome Park	19
Camp Lotus Campland on the Bay	50	King Island Resort	21	Pismo Sands RV Resort Pomo RV Park & Campground	39 4	Trinity Lake KOA	7
Canyon Creek Resort	11	King's River RV Resort	20	Ponderosa RV Resort	27	Truckee River RV Park	32
Canyon RV Park	45	Kit Fox RV Park	20	Premier RV Resorts - Redding	7	Turtle Beach RV Park	20
Capitol West RV & Mobile Home Park	20	L		Pyramid Lake RV Resort	45	Twain Store & RV Park	31
Carmel By The River RV Park	37	La Pacifica RV Park	50	Q		Twenty Nine Palms Resort	57
Casa de Fruta Orchard Resort	38	Laguna Del Sol	20	Quail Valley RV Park	33	U	
Casini Ranch Family Campground	11	Lake Francis Resort	27	R		Uvas Pines RV Park	12
Castaic Lake RV Park	45	Lake Isabella/Kern River KOA Lake Minden RV Resort	34 19	Ramblin' Redwoods Campground & RV P	ark 3	V	
Catalina Spa RV Resort	57 57	Lake of the Springs RV Resort	27	Rancho Colina	38	Valencia Travel Village	45
Cathedral Palms Resort Cava Robles	57 38	Lake of the Woods Mobile Village	45	Rancho Los Coches RV Park	49	Vasco Mobile Home Park Ventura Oaks	13 42
Champagne Lakes RV Resort	49	Lakeridge Camping & Boating Resort	20	Rancho Oso RV & Camping Resort	39	Ventura Gaks Ventura Ranch KOA	42 45
Chateau Shasta MH & RV Park	7	Lakeshore Inn & RV	7	Redcrest Resort	3	Viking RV Park	20
Chula Vista RV Resort & Marina	50	Lassen RV Resort	7	Redwood Resort RV Park & CG	37	Village Camper Inn	3
Clear Lake Campground	4	Launch Pointe	53	Redwoods River Resort & Campground	3	The Village at Childs Meadow	8
Cloverdale Wine Country KOA	11	Le Sage Riviera	39	Reflection Lake RV Park	53 19	Vines RV Resort	38
Coachland RV Park	32	Lighthouse Trailer Resort & Marina	53	Riffles RV Park & Campground Rio Bend RV & Golf Resort	58	Vineyard RV Park	20
Coleville/Walker KOA	32	Lilac Oaks Campground Loomis RV Park	49 27	River Bend Resort	11	W	
Collins Lake Recreation Area	27	Loon Lake Lodge & RV Park	60	River Ranch RV Park	31	Waiiaka RV Park	7
Coloma Resort Cotillion Gardens RV Park	27 37		00	River's Edge RV Park	3	Waterfront RV Park	45
Crane Lakeside Park & Resort	53	Mad River Rapids RV Park	3	Riverland RV Resort	57	Webber Lake Campground	32
Cypress Morro Bay RV & MH Park	39	Malibu Beach RV Park	45	Riverside Campground & Cabins	38	Western Village Mobile Home Park	58
P		Mammoth Mountain RV Park	33	Riverwalk RV Park & Campground	3	Wilderness Lakes RV Resort Windsor Wine Country RV Park	53 11
Dean Creek Resort	3	Manor Oaks Overniter	4	Rosa Vista Trailer Park	13	Wine Country RV Park - Sonoma	11
Deer Creek RV Park	21	Marble Quarry RV Park	28	Russian River RV Resort & Campground	11	Wine Country RV Resort	38
Del Loma RV Park & Campground	7	Marin Park	12	The RV Park at Black Oak Casino	28	Wishon Village	33
Del Yermo RV Park	58	Marina Dunes RV Park	37	Sagramanta Shada DV Dark	20	Woods Valley Kampground	49
Delta Marina RV Resort	17	Marina RV Park	7	Sacramento Shade RV Park Sam's Family Spa Hot Water Resort	20 57	X	
Delta Shores Resort & Marina	16	Merced River Resort	20	Samoa Village	53	Xaa-wan'-k'wvt Village & Resort	3
Desert View Mobile Home Club	58	Midway RV Park	20	San Benito RV & Camping Resort	38	Y	
Dillon Beach Resort	11	Mirabel Trailer Park & Campground Mission Bay RV Resort	11 50	San Diego Metro KOA	50	Yanks RV Resort	38
Dockweiler Beach RV Park	45	Morena Mobile Village	50	San Francisco North Petaluma KOA	11	Yogi Bear's Jellystone Park	
E	47	Morgan Hill RV Resort & Campground	12	San Francisco RV Resort	12	Camp-Resort at Tower Park	17
Eddo's Harbor & RV Park	17	Morro Dunes RV Park	38	The Sands RV & Golf Resort	57	Yosemite Lakes RV Resort	33
Evergreen RV Park	42	Motorcoach Country Club	58	Santa Barbara Sunrise RV Park	39	Yosemite Pines RV Resort	00
				Santa Cruz Ranch RV Resort	37	& Family Lodging	32



Explore the West

HEAD WEST FOR YOUR NEXT CAMPING ADVENTURE!

Choose from 11 premier Sun RV Resorts throughout California and Utah and enjoy premium accommodations, beautiful weather and endless attractions.

Whether you're looking for a couple's getaway, a family friendly escape, or the perfect spot for your next group outing, we've got you covered with our RV, tent sites, and fully equipped vacation rentals. Find us near or in popular cities including:

CALIFORNIA

San Diego

• Chula Vista RV Resort | 888-303-7063

The Coachella Valley

- The Sands RV & Golf Resort | 877-426-5882
- Indian Wells RV Resort | 844-729-4885

Paso Robles

- Cava Robles RV Resort | 866-835-1677
- Vines RV Resort | 877-820-0940
- Wine Country RV Resort | 866-550-2117

Plymouth

• 49er Village | 844-726-5472

UTAH

Moab

- Archview RV Resort & Campground | 877-396-3630
- Canyonlands RV Resort | 877-415-3991
- Moab Valley RV Resort | 877-418-8535

Salt Lake City

• Pony Express RV Resort | 877-421-7002







RV SITES · VACATION RENTALS · HOME & COTTAGE SALES











ENJOY RESORT-STYLE AMENITIES

- Full Hookup Sites
- Fitness Centers
- Heated Swimming Pools
- Hot Tubs & Spas
- Wine Tasting
- Game Rooms & Billiards
- Golf
- National Parks
- Restaurants
- Convenience Stores
- WiFi Available
- Dog Parks

*Amenities vary by resort. Please visit our website for complete details.

10% First-Time Visitor Special RV Sites and Vacation Rentals

Promo Code:

RV: 2CAMPCA10-RV | Rental: 2CAMPCA10-VR

* Guest must be new visitor to resort. Limited availability in peak season and is not valid during holidays or special events. Occupancy and site type limitations apply. Offer can only be used one time per resort for a maximum of one month. Rates are subject to availability and change. Offer cannot be combined with any other offer or reservation, and may expire at any time.









See What Luxury Really Looks Like

Located in the famous Palm Springs resort area and just east of La Quinta and Indian Wells lives another resort community known for its breathtaking beauty. Motorcoach Country Club offers majestic views in

every direction from your choice of three unique lots, Waterfront, Golf Course and Privacy.

Ownership Opportunities Also Available

9 Hole Golf Course • Tennis Courts State-of-The-Art Hookups • 5-Star Fine Dining • Fitness Center • Bocce Ball • Yacht Club • Swimming Pools Private Waterways for Boating • Endless Activites





Rental: (888) 277-0789 • (760) 863-0789 Motorcoach Country Club, 80-501 Avenue 48, Indio, CA 92201

www.motorcoachcountryclub.com 🙃





